

GPS in Space and the Vision for Space Exploration

Dr. Scott Pace Associate Administrator for Program Analysis and Evaluation NASA




Location 2006 Conference Bangalore, India June 6, 2006

Outline

- GPS Background
- NASA Science Applications of GPS
- NASA GPS Monitoring
 - GPS L2C Monitoring
 - GNSS Monitoring
- NASA Use of GPS in Space
 - Science Receivers
 - High Earth Orbit
 - Human Missions
 - Integrated Navigation and Communications
 - TASS
- The Vision for Space Exploration
- India US Cooperation

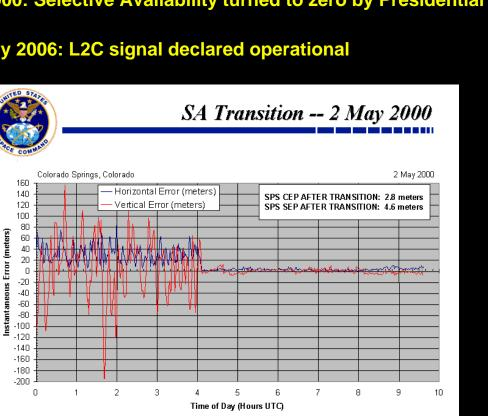
GPS History: In the beginning there was...


- 1962-1996: Navy Navigation Satellite System (NNSS), also known as Transit
 - Few hundred meter accuracy
 - Required knowing altitude and velocity, not very useful for air applications
 - Limited coverage and 35-100 min periods of unavailability
- 1972: Naval Research Laboratory's Timation Satellites
 - Provide precise time and time transfer
 - Could provide navigation information through side-tone ranging
 - 3rd satellite used as technology demonstrator for GPS
- 1972: U.S. Air Force Project 621B
 - Demonstrated operation of satellite-ranging signal based on pseudorandom noise (PRN)



GPS Milestones 1973- to date

- 1973: Joint Program Office (JPO) formed 0
- **1978: First GPS satellite launched** 0
- 1984: Presidential decision to make available to civilian 0 community
- 1998: Announcement that 2 new civilian signals would be • provided by GPS
- May 2000: Selective Availability turned to zero by Presidential 0 order
- January 2006: L2C signal declared operational 0







Current GPS

24 satellite nominal constellation

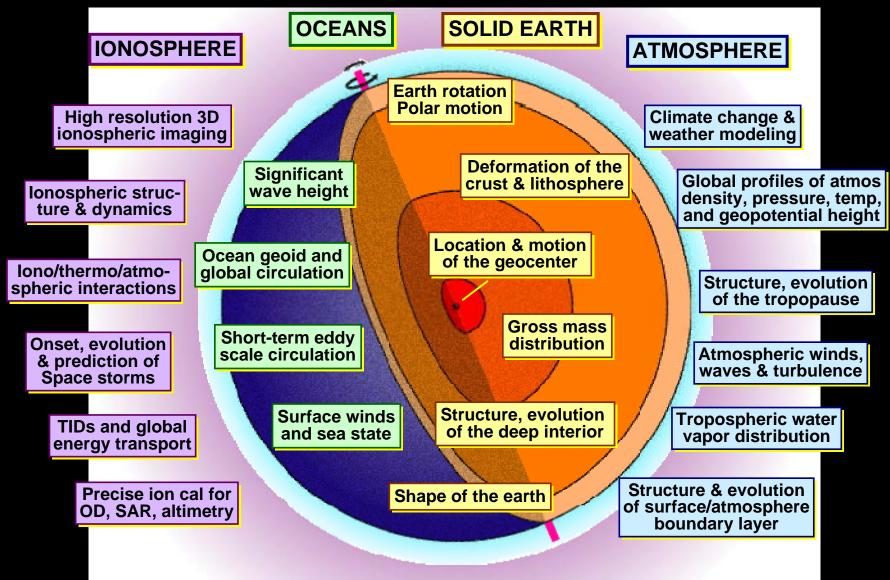
- 15 Block II/IIA satellites operational
- 12 Block IIR satellites operational
 - 12 of 21 Block IIR satellites on orbit
 - Launch failure on IIR-1
 - Modernizing remaining 8 Block IIR satellites, known as IIR-M, to include two new military signals and a second civilian signal (L2C)
- 1 Block IIR-M satellite operational
- Latest Launches:
 - 6 Nov 04 (GPS IIR-13)
 - 25 Sep 05 (GPS IIR-14(M))
- Continuously assessing constellation health to determine launch need
- Global civil service performance commitment continuously met since December 1993






Launch of GPS IIR-14(M)

Science Applications of GPS: Probing the Earth



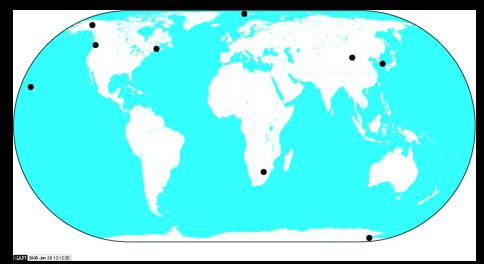
Science Applications of GPS: Southern California Integrated GPS Network (SCIGN)

 SCIGN is operated and maintained by NASA, SOPAC (Scripps Orbit And Permanent Array Center), and USGS (U.S. Geological Survey)



GPS Monitoring: L2C Civil Tracking

L2C Tracking Network

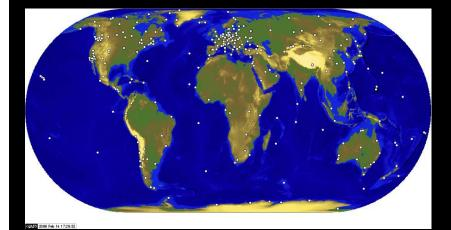


The first 2RM GPS satellite, PRN17, launched on September 26, 2005. The new civil signal, L2C, was first tracked by a JPL GPS Blackjack receiver at JPL on October 21, and a little later by a small global network of L2C-capable Trimble receivers that were deployed by JPL for this purpose.

- NASA/JPL deployed a global network of L2C receivers with real-time communications
- Additional L2C-capable receivers were deployed by IGS partners
- Enables a robust assessment of the civilian performance of the new L2C capability
- Current status:
 - Real time L2C signal performance monitoring by GDGPS System
 - > Data archiving
 - Characterizing transmitter code biases for this new signal
 - Signal is tracked in space by JPL's BlackJack GPS receiver on the SAC-C spacecraft

GNSS Monitoring: IGS

- The IGS is a voluntary federation of more than 200 worldwide agencies that pool resources and permanent GNSS station data to generate precise GNSS products.
- Over 350 permanent geodetic GNSS stations operated by more than 100 agencies worldwide comprise the IGS network. Currently the IGS supports two GNSS: GPS and GLONASS.
- NASA funds two centers, JPL and GSFC, to support IGS:
 - Day-to-day management and coordination by the IGS Central bureau.
 - Responsibility and management of NASA's global GPS network that contributes to the IGS Network.
 - An Analysis Center (one of eight) for GPS orbits, clocks, and reference frame products.
 - An IGS Global Data Center where full access to data and products is provided.



IGS World Tracking Network

Fairbanks, Alaska, USA






Robledo de Chavela, Spain



Hyderabad, India

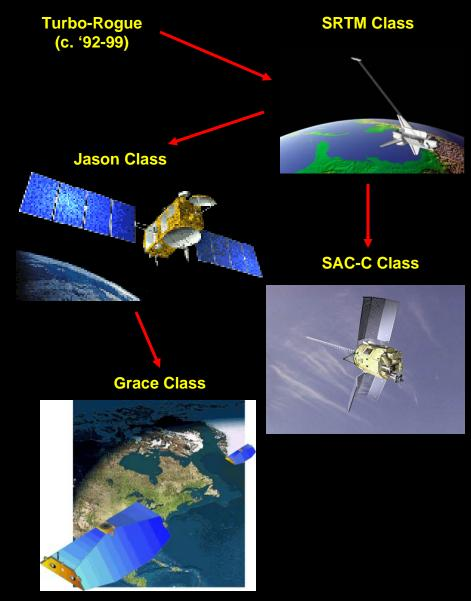
Use of GPS in Space

- Many current applications in Low Earth Orbit within the GPS Terrestrial Service (up to 3000 km)
- Many emerging space users of GPS
 beyond Low Earth Orbit
 - Geostationary Orbits
 - High Earth Orbits (Apogee above GEO altitude)
- Space users in the Space Service Volume (beyond 3000 km altitude) share unique GPS signal challenges
- GPS space flight experiments in high orbits have shown that existing signal availability becomes more limited due to:
 - Geometry between the SV and the space user
 - Vast signal strength changes due to signal path length variations (near/far problem)
- Robust GPS signals in the Space Service Volume:
 - Needed to support future civil and military space requirements
 - Will open unprecedented science opportunities for 21st century space vehicles



Space Applications of GPS: Blackjack Science Receivers

Blackjack Family ('99 to present)



Features:

- Developed at JPL and available in multiple configurations
- Tracks GPS occultations in both open-loop and closed-loop modes
- Tracks simultaneously from multiple antennas

Missions:

SRTM Feb 2000, CHAMP Jul 2000, SAC-C Nov 2000, JASON-1 Dec 2001, GRACEs 1 and 2 Mar 2002, FedSat Dec 2002, ICESat Jan 2003, COSMICs 1 through 6 Mar 2006, CnoFS Apr 2006, Terrasar-X Jul 2006, OSTM 2008

Results:

- Shuttle Radar Topography Mission (SRTM): 230km alt / 45-cm orbit accuracy
- CHAMP: 470-km alt / < 5-cm orbit accuracy
- SAC-C: 705-km alt / < 5-cm orbit accuracy
- GRACE: 500-km alt (2 s/c) / 2-cm orbit accuracy, 10-psec relative timing, 1-micron K-band ranging, few arcsecond attitude accuracy with integrated star camera heads

Space Applications of GPS: Space Shuttle and International Space Station Receivers

Miniaturized Airborne GPS Receiver (MAGR-S)

- Modified DoD receiver to replace TACAN on-board the Space Shuttle
- Designed to accept inertial aiding and capable of using PPS
- Single-string system (retaining three-string TACAN) installed on OV-103 Discovery and OV-104 Atlantis, three-string system installed on OV-105 Endeavour (TACAN removed)
- GPS available during re-entry of STS-114 / OV-103 Discovery
- GPS now certified for orbit and entry navigation

STS-114 Landing



Space Integrated INS/GPS (SIGI)

- Flight tests on the shuttle supported development
- The ISS provides an array of 4 antenna on the T1 truss assembly
- Currently in operation

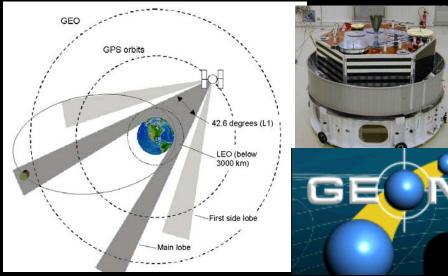




Space Applications of GPS: High Earth Orbit Receivers

Expanding use of GPS well beyond LEO...


AMSAT Flight Experiment – Measurements of GPS Side-Lobes



GEONS Software

- Flight software package developed by NASA to provide onboard orbit determination
- Processes GPS data, one-way forward-link Doppler data from ground stations and TDRSS, optical measurements from attitude sensors, and inter-satellite crosslink data
- Simultaneously estimates absolute and relative orbital states for satellites and satellite formations
- Employs an extended Kalman filter (EKF) augmented with physically representative models for gravity, atmospheric drag, solar radiation pressure, clock bias and drift to provide accurate state estimation and a realistic state error covariance

Navigator GPS Receiver



- FFT-based signal acquisition engine provides extremely fast acquisition times
- Extending correlation interval to full 20ms data bandwidth provides acquisition and tracking below 25 dB-Hz
- Integrated GEONS navigation software
- Implemented in General Dynamics development board: Xilinx FPGAs with ColdFire microprocessor - hardware test results indicate 10 meter orbit determination accuracies achievable at GEO
- Space qualified design using Actel FPGAs, in development for relative navigation sensor experiment on HST Servicing Mission 4 flight (ETU available September 2006)
- Future flight opportunities: MMS, GOES

Space Applications of GPS: LPT Receiver

The Low Power Transceiver (LPT) is a software radio that combines navigation and communication functions into a single unit

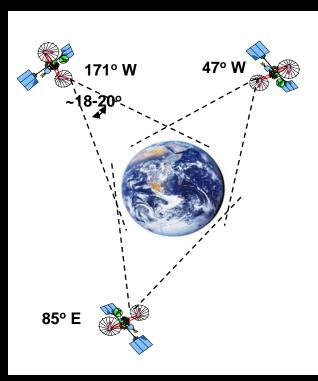
- Developed by ITT Industries under NASA technology development sponsorships
- Communications capabilities include:
 - TDRSS SSA and MA
 - NASA GN/AFSCN S-band
 - LPT crosslink
- Navigation capabilities
 - Up to 32 channel L1/L2 GPS receiver
 - Real-time orbit determination using the <u>GPS Enhanced Orbit Determination</u> <u>Experiment (GEODE) flight software</u>
 - Software developed by NASA GSFC

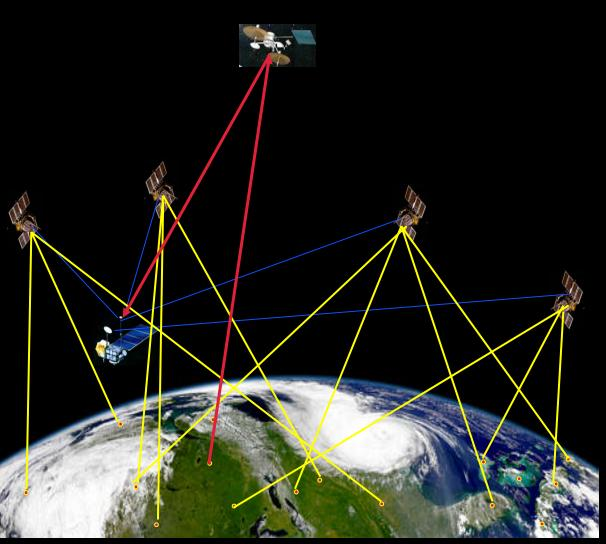


3rd Generation LPT

Space Applications of GPS: GDGPS & TASS

- TDRS Augmentation Service for Satellites (TASS) provides Global Differential GPS (GDGPS) corrections via TDRSS satellites
- Integrates NASA's Ground and Space Infrastructures
- Provides user navigational data needed to locate the orbit and position of NASA user satellites






The Vision for Space Exploration (VSE) : Mandate

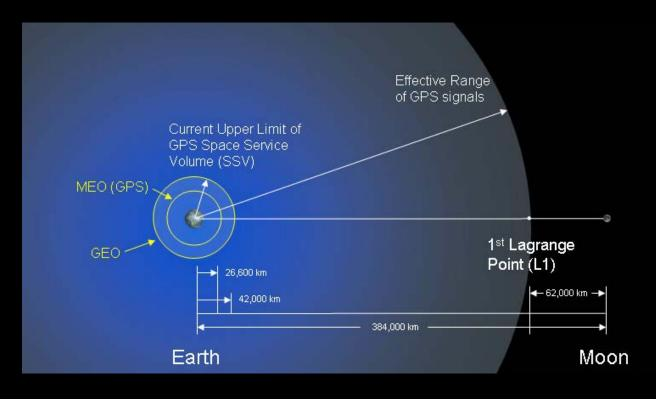
• On January 14, 2004 the US President announced a new vision for NASA to

- Implement a sustained and affordable human and robotic program to explore the solar system and beyond;
- Extend human presence across the solar system, starting with a human return to the Moon by the year 2020, in preparation for human exploration of Mars and other destinations;
- Develop the innovative technologies, knowledge, and infrastructures both to explore and to support decisions about the destinations for human exploration; and
- Promote international and commercial participation in exploration to further U.S. scientific, security, and economic interests.



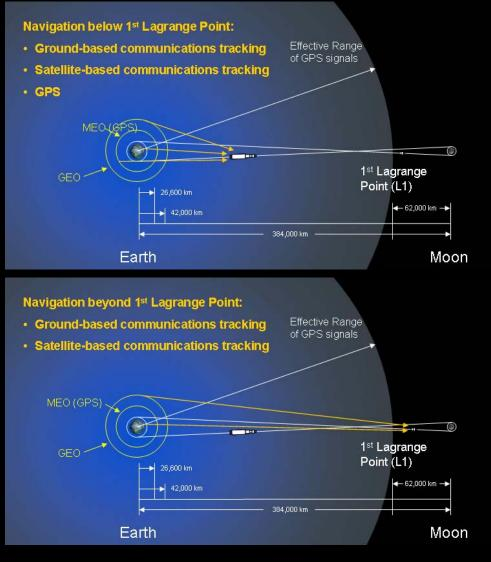
GPS in Space – Beyond GEO, and on to the Moon

- GPS signals effective up to the Earth-Moon 1st Lagrange Point (L1)
 - 322,000 km from Earth
 - Approximately 4/5 the distance to the Moon
- GPS signals can be tracked to the surface of the Moon, but not usable with current GPS receiver technology



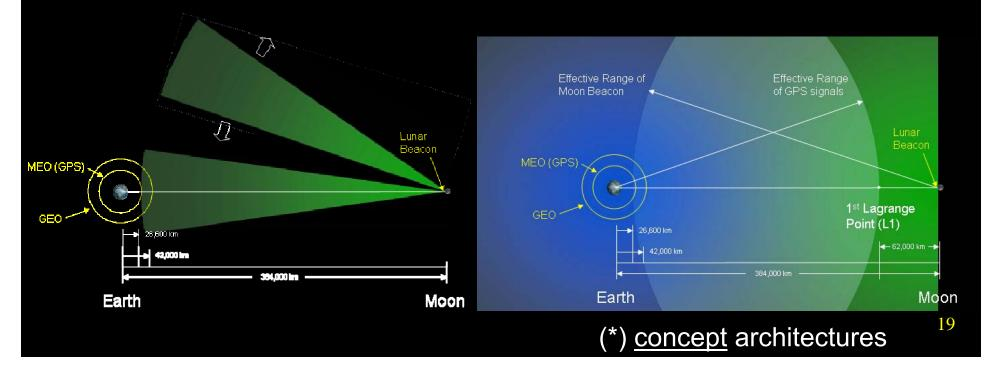
Earth-Moon Navigation

- Navigation options include:
 - Earth-based ground tracking
 - Earth-orbiting satellites (GEO Tracking and Data Relay Satellite System – TDRSS)
 - GPS
 - Integrated approach using all available signals described above via a software radio
 - Autonomous navigation (inertial, celestial)



Beyond GPS – Earth-Moon Navigation

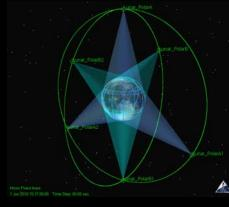
- Concept Lunar Beacon/s
 - Placing one, or more, GPS payloads (Moon Beacon) on the surface of the Moon*
 - Fixed pointing and/or moving beam
 - The Moon beacon could be synchronized to GPS time via a space internet link
 - A hardware assisted network time transfer technique could be implemented providing 3 nanosecond time synchronization to GPS time



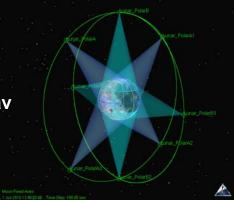
Beyond GPS – Lunar Surface Navigation


Lunar Satellite Constellations

- Provide integrated communications and navigation (Com/Nav)
- Develop a communications capability to provide a substantial increase in data rates and connectivity




Polar 6/2/1 Com/Nav Constellation & Surface Coverage* Polar 8/2/1 Com/Nav Constellation & Surface Coverage*







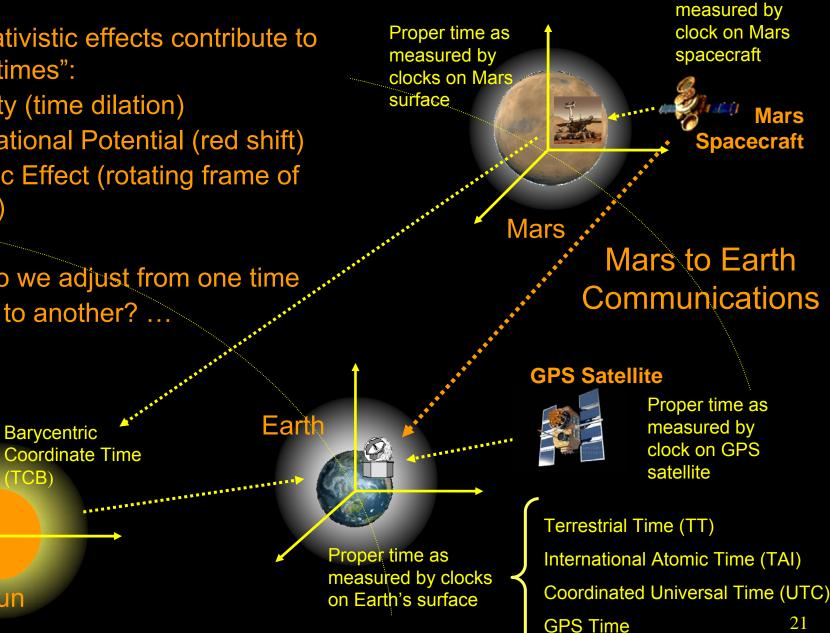


Planetary Time Transfer

Three relativistic effects contribute to different "times": (1) Velocity (time dilation) (2) Gravitational Potential (red shift) (3) Sagnac Effect (rotating frame of reference)

So how do we adjust from one time reference to another?

Sun

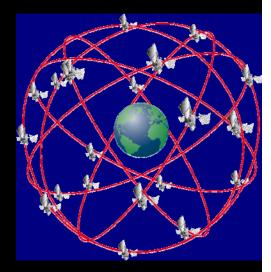


Proper time as

GPS as Solar System Time

- GPS provides a model for timekeeping and time dissemination
- GPS timekeeping paradigm can be extended to support NASA space exploration objectives
- Common reference system with appropriate relativistic transformations

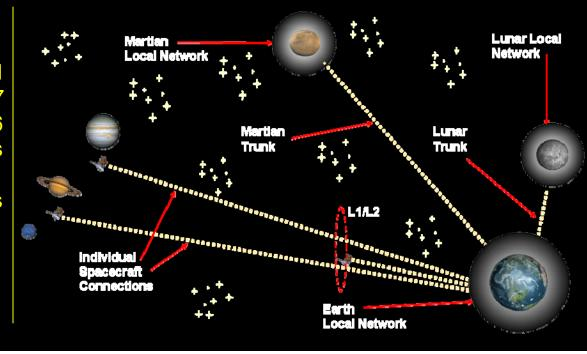
Objective: Integrated Interplanetary Navigation and Communications



Relativistic corrections in the GPS

Time dilation (μ s per day)- 7.1Redshift (μ s per day)+ 45.7Net secular effect (μ s per day)+ 38.6Residual periodic effect *46 ns(amplitude for e = 0.02)133 nsSagnac effect *133 ns(maximum for receiverat rest on geoid)

*Corrected in receiver



The Future of Positioning, Navigation, and Timing?

(old and new)

Cape Henry, VA, Lighthouses

Pharos of Alexandria, Egypt

Ancient Sun Dial



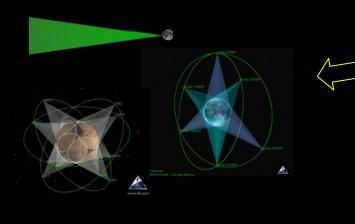



Harrison

Clock

GPS Satellites

Beacons and/or GPS-like Satellites on other Planetary Bodies





USCG Loran-C station, Pusan, South Korea, 1950s





Transit Satellites



India – US Cooperation

- India US consultations on the development of the GPS and Geo-Augmented Navigation System (GAGAN)
- Participation in the International GNSS Service (IGS)
 - Currently tracks GPS and GLONASS
 - Galileo to be added
- Participating in the Big 6 Space Faring Nation Moon & Mars Spectrum Coordination Meetings
- US instruments on Chandrayaan-1
 lunar mission



IGS World Tracking Network



Signing of ISRO-NASA Memorandum of Understanding in May 2006



Chandrayaan-1 Spacecraft

