
## An Expurgated History of the GPS Revolution

on the occasion of the 50<sup>th</sup> anniversary of its initial approval in December of 1973

By Bradford Parkinson - (There at the beginning)

Plebe "Knowledge" at US Naval Academy in 1953

"1898 -Laws of the Navy" -Law 5:




Plebe "Knowledge" at US Naval Academy in 1953


"1898 -Laws of the Navy" -

<u>Law 5:</u>


On the strength of <u>one link</u> in the cable dependeth the might of the chain;

Who knoweth when thou may be tested? So live that thou bearest the strain.





# GPS weathering Protracted Storm (1972 to 1978)



"On the strength of one link in the cable dependeth the might of the chain; "

# GPS weathering Protracted Storm (1972 to 1978)

The Anchor and the chain links had to hold in spite of:

- Multiple Technical Challenges,
- · Complexity of Interface Management

(My Office was acting as Integration Managers

- Attacks on the GPS budget,
- Extreme Hostility by the operational; Air Force



## Setting the Scene: The Ancient Era of 1966

- There were no:
  - o PCs
  - CDs and DVDs
  - Cell Phones/Text Messaging
  - Satellite TV
  - o Internet
    - Streaming
    - Google
    - Facebook
  - eMail
  - o iPODS
  - HDTV

## Setting the Scene: The Ancient Era of 1966

- And there was no Monday night Football !!! · Nor was there a GPS - but
  - There was an existing Satellite-based

    Navigation System-USN Transit
    - - **HDTV**

Original "GPS" System Study- USAF 621B

The Woodford/Nakamura Secret System Study

Preliminary 1964 - Final Classified Report in 1966



Original "GPS" System Study- USAF 621B

The Woodford/Nakamura Secret System Study


Preliminary 1964 - Final Classified Report in 1966

	Document		- UNCLASSIFIED	TOR-1001(2525-17)-1
A66		(U) Bri	efing- Navigation Satellite S	
ARC	<b>Hoya</b> Hives 22206	Pro	epared by J. B. WOODFORD and H. NAKAMURA	PROPERTY OF AEROSPACE CORPORATION RETURN TO LIBRARY
	TO BE TAKE	FERENCE TEPAI	System Planning Division  red for COMMANDER SPACE SYSTEMS DIVISIO  AIR FORCE SYSTEMS COMMAND  LOS ANGELES AIR FORCE STATION  Los Angeles, California	N N
Try programming and the company of the same of the sam	By Authority	of ADG/4	EL SEGUNDO TECHNICAL OPER UNCLASSIFIED	RATIONS • AEROSPACE CORPORATION CONTRACT NO. AF 04(695)-1001
	CLASSIFICATION CHANGED TO  Unclassified  By Authority of A D G /4  By AOC 18 Date 10/10/19		refeed	

Original "GPS" System Study- USAF 621B

The Woodford/Nakamura Secret System Study

Preliminary 1964 - Final Classified Report in 1966



(U) Briefing- Navigation Satellite Study

AUGUST 1966

AEROSP RETUI



TOR-1001(2525-17)-1

Prepared by J. B. WOODFORD and H. NAKAMURA System Planning Division

#### FOR REFERENCE

NOT TO BE TAKEN FROM THE ROOM

repared for COMMANDER SPACE SYSTEMS DIVISION AIR FORCE SYSTEMS COMMAND LOS ANGELES AIR FORCE STATION Los Angeles, California



CLASSIFICATION CHANGED TO ADG/4 By Authority of Date 10/10/19

EL SEGUNDO TECHNICAL OPERATIONS • A EROSPACE CORPORATION CONTRACT NO. AF 04(695)-1001

INGLASSIFIED

## Original "GPS" System Study- USAF 621B The Woodford/Nakamura Secret System Study


Preliminary 1964 - Final Classified Report in 1966

1	LIBRARY  ument No. All 6985	UNCLASSIFIED	TOR-1001(2525-17)-1
A66 06585	(U) Briefi	ng- Navigation Satellite Study  AERG	PROPERTY OF

Originally Classified Secret and could not be discussed in Public – Not declassified until 1979

### 6 years after GPS Definition

This was the real foundation of the decisions in the "Lovely-Halls" Pentagon Meeting



### Original "GPS" System Study- USAF 621B

The Woodford/Nakamura <u>Secret</u> System Study Preliminary 1964 - Final Classified Report in 1966

1	LIBRARY  11 No. 466-6985	UNCLASSIFIED	TOR-1001 <b>(2525-17)-1</b>
A66 06585	(U) Briefin	ng- Navigation Satellite Study	EROSPACE AST OF


Originally Classified Secret and could not be discussed in Public – Not declassified until 1979

6 years after GPS Definition

This was the real foundation of the decisions in


Woodford and Nakamura Option # 12 Was the <u>First</u> of three great innovations that were the foundation of GPS:

Four Simultaneous Ranging measurements to find 4-Dimensional Position




#### The GPS Soothsayer

Dr. Ivan Getting
President and CEO
Aerospace Corporation




#### The GPS Soothsayer

Dr. Ivan Getting
President and CEO
Aerospace Corporation



Air Force Sponsor
Lt.Gen Kenneth Schultz

Commander SAMSO



The GPS Soothsayer

Dr. Ivan Getting
President and CEO
Aerospace Corporation



The GPS "Godfather"

Dr. Mal Currie

Undersecretary of Research and Engineering for the Office of Defense




The GPS
Air Force Sponsor
Lt.Gen Kenneth Schultz

t.Gen Kenneth Schultz
Commander SAMSO

## Failure

## Early Links in the Chain - <u>Defining GPS</u> - The <u>Lonely Halls</u> Meeting -GPS "Architected" -

"Labor Day" Weekend (Saturday, 1 Sept. 1973 - Monday, 3 Sept. 1973)



# The Pentagon "Lonely Halls" System Design Meeting

Program Office/Aerospace in Attendance (~12 attendees)

**Design:** Confirmation of Fundamental 621B concept (4 Sats in view)

# The Pentagon "Lonely Halls" System Design Meeting

Program Office/Aerospace in Attendance (~12 attendees)

**Design:** Confirmation of Fundamental 621B concept (4 Sats in view)

o Selection of USAF/621B CDMA Signal structure

## The Pentagon "Lonely Halls" System Design Meeting

Program Office/Aerospace in Attendance (~12 attendees)

**Design:** Confirmation of Fundamental 621B concept (4 Sats in view)

- o Selection of USAF/621B CDMA Signal structure
- O But direct to Space-hardened Atomic Clocks (Advocated by 621B and Timation actively pursued by Timation/NRL)

## The Pentagon "Lonely Halls" System Design Meeting

Program Office/Aerospace in Attendance (~12 attendees)

**Design:** Confirmation of Fundamental 621B concept (4 Sats in view)


- o Selection of USAF/621B CDMA Signal structure
- O But direct to Space-hardened Atomic Clocks (Advocated by 621B and Timation actively pursued by Timation/NRL)
- O 24 Space Vehicles Constellation- Orbits modified to Inclined 11H 58.03M Sidereal Semi -Synchronous (stable test area Yuma)

## The Pentagon "Lonely Halls" System Design Meeting


Program Office/Aerospace in Attendance (~12 attendees)

Design: Confirmation 1 Fundamental 621B concept (4 Sats in view)

- o Selection of USAF/621B CDMA Signal structure
- O But direct to Space-hardened Atomic Closs 3 Advocated by 621B and Timation actively pursued by Timation/NRL
- O 24 Space Vehicles Constellation- Orbits modified to Inclined
   11H 58.03M Sidereal Semi -Synchronous (stable test area Yuma)




(1513 The Prince-Ch. VI)



(1513 The Prince-Ch. VI)


"and it ought to be remembered that there <u>is</u>
nothing more difficult to take in hand, more
perilous in its success, <u>than to take the lead</u>
in the introduction of a <u>new order of things</u>.



(1513 The Prince-Ch. VI)

"and it ought to be remembered that there <u>is</u> nothing more difficult to take in hand, more perilous in its success, <u>than to take the lead</u> in the introduction of a <u>new order of things</u>.

Because the <u>innovator has for enemies</u> <u>all</u> those <u>who have done well</u> under the old conditions, and <u>lukewarm defenders</u> in <u>those</u> <u>who may do well</u> under the new.



(1513 The Prince-Ch. VI)

"and it ought to be remembered that there <u>is</u> nothing more difficult to take in hand, more perilous in its success, <u>than to take the lead</u> in the introduction of a <u>new order of things</u>.

Because the <u>innovator has for enemies</u> <u>all</u> those <u>who have done well</u> under the old conditions, and <u>lukewarm defenders</u> in <u>those</u> <u>who may do well</u> under the new.

This <u>coolness arises partly from fear</u> of the opponents..., and <u>partly from the incredulity</u> <u>of [people]</u>, who do not readily believe in new things until they have had long experience with them."

Phase-One Demonstration Approved December 1973
- <u>Civil use offered</u>, <u>but at risk</u>

Phase-One Demonstration Approved December 1973 - Civil use offered, but at risk

- Budget about \$150M (1973\$), and included:
  - 4 Initial Satellites (Later 6)
  - 4 Launch Vehicles and operations
  - Ground Master Control and 6 worldwide monitors
  - 7 Kinds of User Equipment
  - Extensive, 18 month Test Program, mostly at Yuma Proving Ground

Phase-One Demonstration Approved December 1973 - Civil use offered, but at risk

- Budget about \$150M (1973\$), and included:
  - 4 Initial Satellites (Later 6)
  - 4 Launch Vehicles and operations
  - Ground Master Control and 6 worldwide monitors
  - 7 Kinds of User Equipment
  - Extensive, 18 month Test Program, mostly at Yuma Proving Ground
- ~ 4 Year Development + 1 year of Testing

Phase-One Demonstration Approved December 1973 - Civil use offered, but at risk

- Budget about \$150M (1973\$), and included:
  - 4 Initial Satellites (Later 6)
  - 4 Launch Vehicles and operations
  - Ground Master Control and 6 worldwide monitors
  - 7 Kinds of User Equipment
  - Extensive, 18 month Test Program, mostly at Yuma Proving Ground
- ~ 4 Year Development + 1 year of Testing

And I testified to congress that we were offering the Receiver Signal Spec to the public.

First civil set locked up on GPS within 24 hours of first broadcast (students at Leeds - 1978)

But the signal was <u>not</u> guaranteed!

# Highlighting The Three Major Innovations

## First Essential Link in the Chain - The GPS System Concept USAF/621B Woodford Study - Alt. Passive Ranging Techniques

### RANGE AND RANGE DIFFERENCE SYSTEMS

LOCATION OF COMPUTATION	COMPUTATION PERFORMED BY USER		COMPUTATION PERFORMED BY GROUND STATION	
NAVIGATION RADIO LINK	2 WAY	I WAY	2 WAY	I WAY
USER EQUIPMENT  R = RECEIVER T = TRANSMITTER X = CRYSTAL CLOCK A = ATOMIC CLOCK C = COMPUTER	USER R T X C	GND STA R T A USER USER R R A C X C	USER STA R T X C	USER STA STA USER T A C X C X
APPLICABLE MEASUREMENTS  2 SATS PPH  3 SATS PPP  3 SATS APAPAP	∨ (ALTIMETER) ∨	V/ALTIMETER) V(ALTIMETER)	√ (ALTIMETER) √	V (ALTIMETER) V (ALTIMETER)
	USER ACTIVE	USER PASSIVE	USER ACTIVE	USER ACTIVE

## First Essential Link in the Chain - The GPS System Concept USAF/621B Woodford Study - Alt. Passive Ranging Techniques

### RANGE AND RANGE DIFFERENCE SYSTEMS

LOCATION OF COMPUTATION	COMPUTATION PERFORMED BY USER		COMPUTATION PERFORMED BY GROUND STATION	
NAVIGATION RADIO LINK	2 WAY	I WAY	2 WAY	I WAY
USER EQUIPMENT  R = RECEIVER T = TRANSMITTER X = CRYSTAL CLOCK A = ATOMIC CLOCK C = COMPUTER	USER R T X C	GND STA R T A USER USER R C	USER STA R T X C	USER STA USER T A C X C X
APPLICABLE MEASUREMENTS  2 SATS PPH  3 SATS PPP  3 SATS APAPAP	∨ (ALTIMETER) ∨	V/ALTIMETER) V(ALTIMETER)	√ (ALTIMETER) √	V (ALTIMETER) V (ALTIMETER)
	USER ACTIVE	USER PASSIVE	USER ACTIVE	USER ACTIVE


## First Essential Link in the Chain - The GPS System Concept USAF/621B Woodford Study - Alt. Passive Ranging Techniques

#### RANGE AND RANGE DIFFERENCE SYSTEMS LOCATION OF COMPUTATION PERFORMED COMPUTATION PERFORMED COMPUTATION BY USER BY GROUND STATION NAVIGATION 2 WAY I WAY 2 WAY I WAY RADIO LINK USER GND EQUIPMENT STA 5 R = RECEIVER= TRANSMITTER = CRYSTAL CLOCK USER STA STA USER 6ND USER USER USER USER STA = ATOMIC CLOCK C = COMPUTERGPS (621B demo: 1971/73) x c APPLICABLE MEASUREMENTS √ (ALTIMETER) V/ALTIMETER) ETER) 2 SATS PPh V (ALTIMETER) 3 SATS PPP V (ALTIMETE) 3 SATS ΔΡΔΡΗ V (ALTIMETER) 4 SATS ΔΡΔΡΔΡ USER ACTIVE USER PASSIVE USER ACTIVE USER ACTIVE

57

## Another Essential <u>Link in the GPS Anchor Chain:</u> The Second Essential GPS Innovation: The Unique GPS Signal (CDMA) - now the Worldwide Standard

#### desig

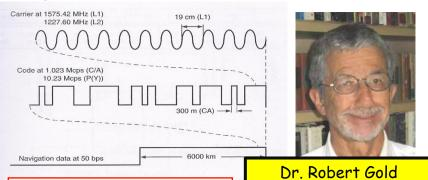


#### Another Essential Link in the GPS Anchor Chain:

#### The Second Essential GPS Innovation:

The Unique GPS Signal (CDMA) - now the Worldwide Standard

#### desig



The "new"

GPS signal (1972)



(Consultant to

Jim Spilker
Stanford
Telecom



new GPS signal
White Sands

Charlie Cahn

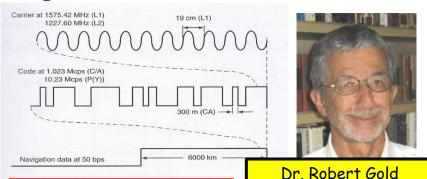
Magnavox

#### Another Essential Link in the GPS Anchor Chain:

#### The Second Essential GPS Innovation:


The Unique GPS Signal (CDMA) - now the Worldwide Standard

#### desig



The "new"

GPS signal (1972)



Charlie Cahn
Magnavox

Jim Spilker
Stanford
Telecom

(Consultant to Magnavox in 1967)

Verifying the new GPS signal White Sands




Bill Fees Aerospace

# The Third Essential Link Space Hardened Atomic Contributors The Third Essential Link Space Hardened Atomic Contributors


# The Third Essential Link Space Hardened Atomic Contributors Contributors



Pete Wilhelm NRL



Timation
First Efforts
to Orbit
Atomic Clocks




Roger Easton NRL

The Third Essential Link -Space Hardened Atomic Cooks & the Link

Contributors



Pete Wilhelm NRL



to Orbit Atomic Clocks

Timation First Efforts


First Miniaturized Atomic Clock -Efratom



Ernst Jechert Efratom



Gerhard Huebner Efratom



Roger Easton NRL

### The Third Essential Link - Space Hardened Atomic Cooks & the Link


**Contributors** 



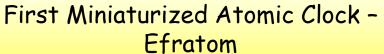
Pete Wilhelm NRL



Timation
First Efforts
to Orbit
Atomic Clocks



Roger Easton NRL





Ernst Jechert Efratom



Gerhard Huebner Efratom



Dick Schwartz Led Satellite Development -Rockwell



First SpaceQualified Atomic
Clock Efratom/ Rockwell



Hugo Fruehauf Rockwell

1. Developing all interfaces between the three major segments: Space, Ground Control, and User Equipment


- 1. Developing all interfaces between the three major segments: Space, Ground Control, and User Equipment
- 2. Near real-time Orbit prediction a few meters (URE) in 90,000 miles of travel

- 1. Developing all interfaces between the three major segments: Space, Ground Control, and User Equipment
- 2. Near real-time Orbit prediction a few meters (URE) in 90,000 miles of travel
- 3. Spacecraft lifetimes approaching ten years (GPS affordability)

- 1. Developing all interfaces between the three major segments: Space, Ground Control, and User Equipment
- 2. Near real-time Orbit prediction a few meters (URE) in 90,000 miles of travel
- 3. Spacecraft lifetimes approaching ten years (GPS affordability)
- 4. A complete family of User equipment that could eventually be miniaturized and produced at low cost.

- 1. Developing all interfaces between the three major segments: Space, Ground Control, and User Equipment
- 2. Near real-time Orbit prediction a few meters (URE) in 90,000 miles of travel
- 3. Spacecraft lifetimes approaching ten years (GPS affordability)
- 4. A complete family of User equipment that could eventually be miniaturized and produced at low cost.
- 5. Evolutionary test concept based on 621B (the "Inverted Range")

### More Links in a Chain that would not break



### Original Hi Anti-jam set

- Multi element antenna
- Inertial coupling
- Long averaging time



USAF Rockwell/Collins General Development Model Operational 1978 (45 years ago!)

### Original Hi Anti-jam set

- Multi element antenna
- Inertial coupling
- Long averaging time



USAF Rockwell/Collins General Development Model Operational 1978 (45 years ago!)

### Original Hi Anti-jam set

- Multi element antenna
- Inertial coupling
- Long averaging time

1978 Test Demonstrated

Ability to fly directly over 10kW jammer with no effect...

NO!

### NO!

L5 is not yet operational

### NO!

- L5 is not yet operational
- <u>ITAR</u> forbids more than 3 elements in civil GPS antennas
  - Although this technology at L band has been known and used for over 60 years
  - Inexpensive A/D devices are off-the shelf
  - A Turkish company is advertising a GPS antenna with 16 elements (and claimed 50 dB of improved Jam resistance, but not backed up with data)

 First JPO: Deputy PMs from all services

- First JPO: Deputy PMs from all services
- · Contracts: Award and Incentive fees

- First JPO: Deputy PMs from all services
- · Contracts: Award and Incentive fees
- Refurbished Atlas F (ICBM) as Booster

- First JPO: Deputy PMs from all services
- · Contracts: Award and Incentive fees
- Refurbished Atlas F (ICBM) as Booster
- User equipment competition

- First JPO: Deputy PMs from all services
- Contracts: Award and Incentive fees
- Refurbished Atlas F (ICBM) as Booster
- · User equipment competition
- Our motto: "Drop 5 bombs in the same hole

- First JPO: Deputy PMs from all services
- Contracts: Award and Incentive fees
- Refurbished Atlas F (ICBM) as Booster
- User equipment competition
- Our motto: "Drop 5 bombs in the same hole

and build a cheap set that navigates"

### Then What?

- First launch of GPS February 1978 44 months after contract award.
- Extensive testing confirmed all capability promises made in 1973...
- In 1979, US Air Force still tried to cancel development, but Civil leadership overruled attempt!

## Two Defining Events (Insured Availability of an accurate, worldwide system)

### Two Defining Events

(Insured Availability of an accurate, worldwide system)

• Pres. Reagan Commits GPS to the World (1983)

### Two Defining Events

(Insured Availability of an accurate, worldwide system)

• Pres. Reagan Commits GPS to the World (1983)

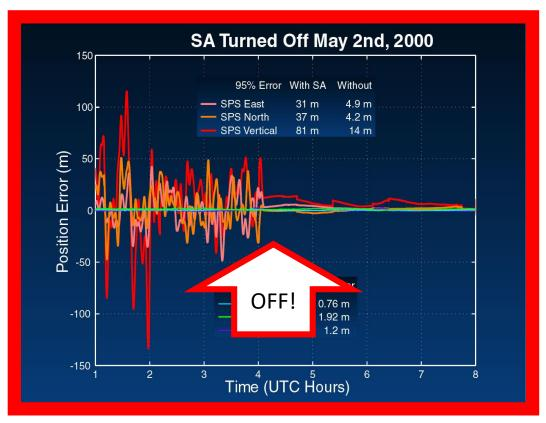
Pres. Bill Clinton
 orders
 Deliberate Errors
 (SA) turned off
 at midnight
 May 1, 2000 (UTC).

### Two Defining Events


(Insured Availability of an accurate, worldwide system)

• Pres. Reagan Commits GPS to the World (1983)

Pres. Bill Clinton
 orders
 Deliberate Errors
 (SA) turned off
 at midnight
 May 1, 2000 (UTC).



### And an Allied Defining Development: The Integrated Circuit





#### 1978 "Manpack"

- "Discrete Transistors
- About 40#
- One Channel/frequency
- Batteries lasted about 6 hours
- About 10 m accuracy

### And an Allied Defining Development: The Integrated Circuit



#### 1978 "Manpack"

- "Discrete Transistors
- About 40#
- One Channel/frequency
- A Modern Chip Batteries lasted about 6 hours
- About 10 m accuracy

## And an Allied Defining Development: The Integrated Circuit

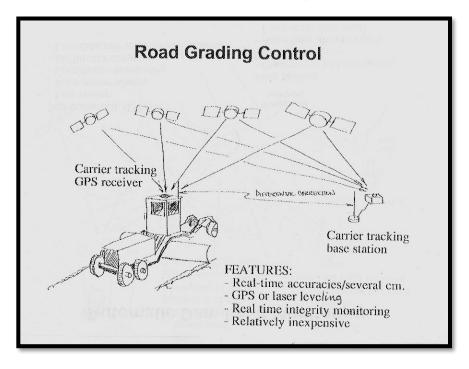


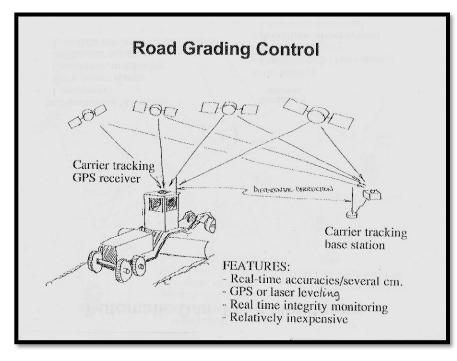
#### 1978 "Manpack"

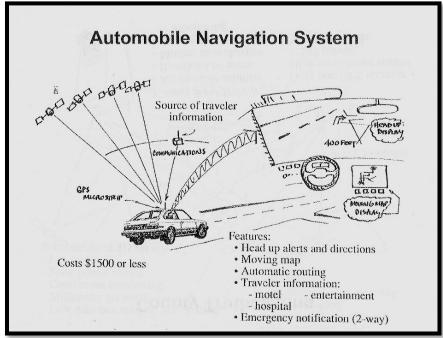
- "Discrete Transistors
- About 40#
- One Channel/frequency
- Batteries lasted about 6 hours
- About 10 m accuracy

- Support 135-channel GNSS
  - Dual-frequency and multiconstellation RTK positioning
  - Support GPS, GLONASS, GALILEO, BEIDOU and QZSS
  - Capable of SBAS (WAAS, EGNOS, MSAS, GAGAN)
- Low power consumption

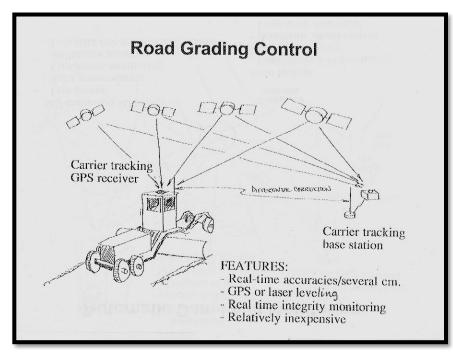
A Modern Chip

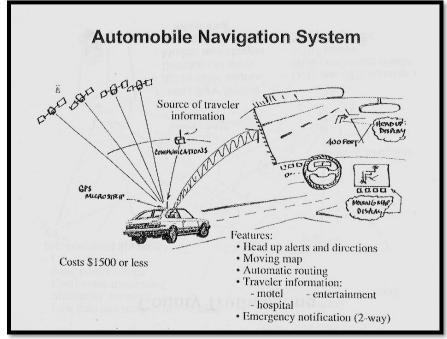







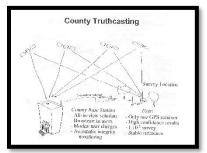
## BP Hand drawn Applications (1978) (Some just <u>slightly</u> ahead of their time)

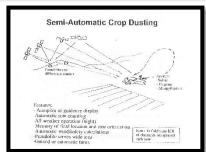





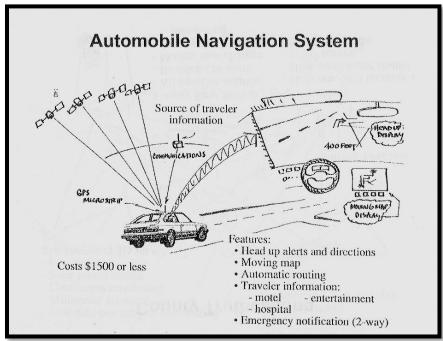


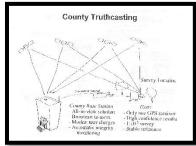


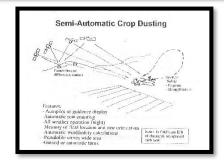







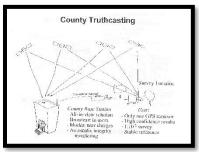















#### GPtS Applications have Proliferated

- · Civil
  - Transportation
    - Aviation
    - Automobile
    - Maritime
    - Rail Control
  - Public Services
  - o Timing & Frequency
  - Surveying
  - o Surveillance
  - o Other
- Military



# GPS Watch - helps find your way home!



# GPS Watch - helps find your way home!

And it "watches"

you 
If you haven't been active recently 
tells you to "Move"



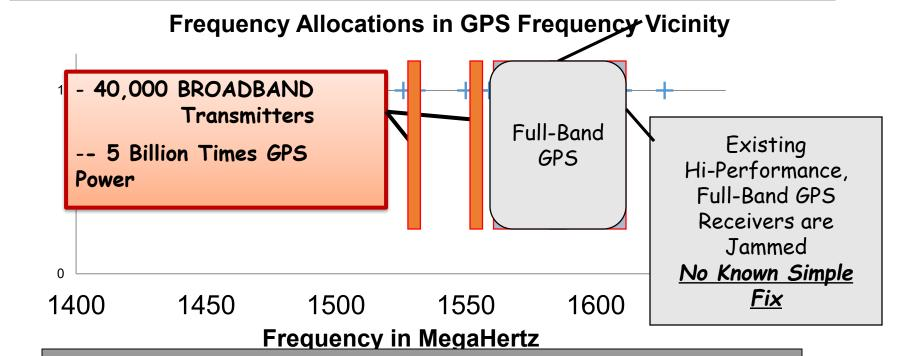
# GPS Robotically Guided Trucks - Wheels 3 meters high



# A Reminder: GPS can guide, but don't select the wrong path...



## An Existential Threat to GPS - FCC Re-allocation of Nearby Band to Higher Power

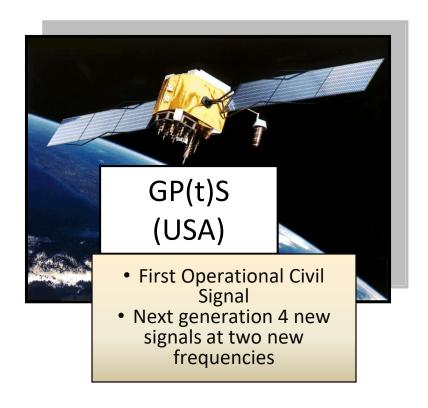


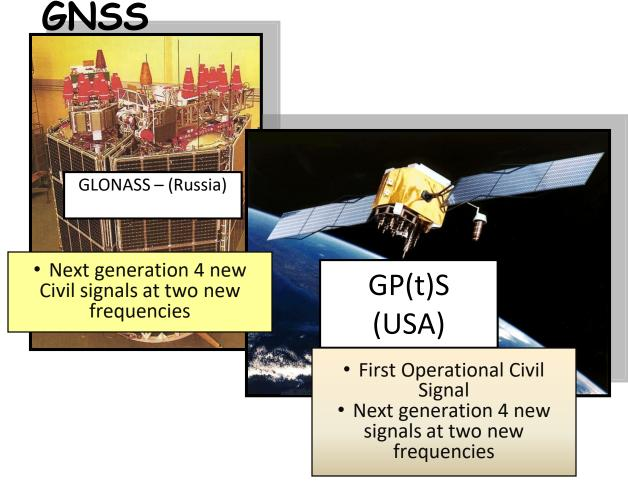
The Ligado Problem:

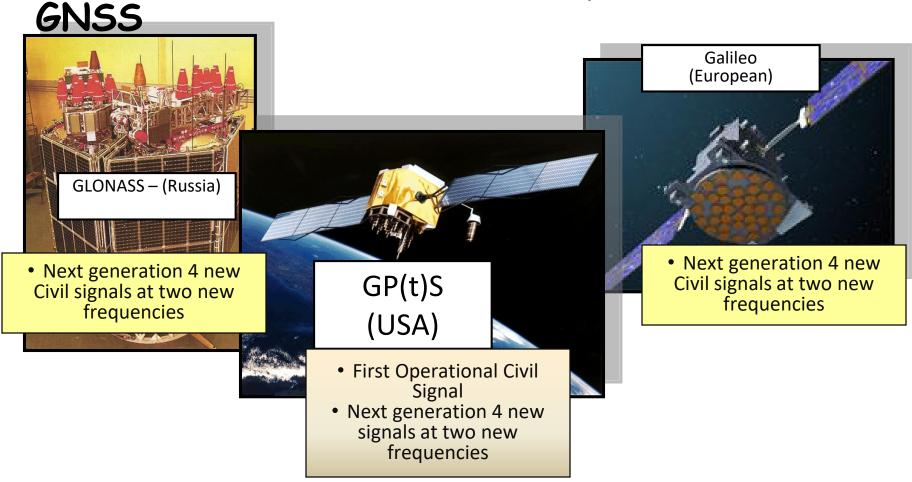
Proximity (geographic and RF spectrum)

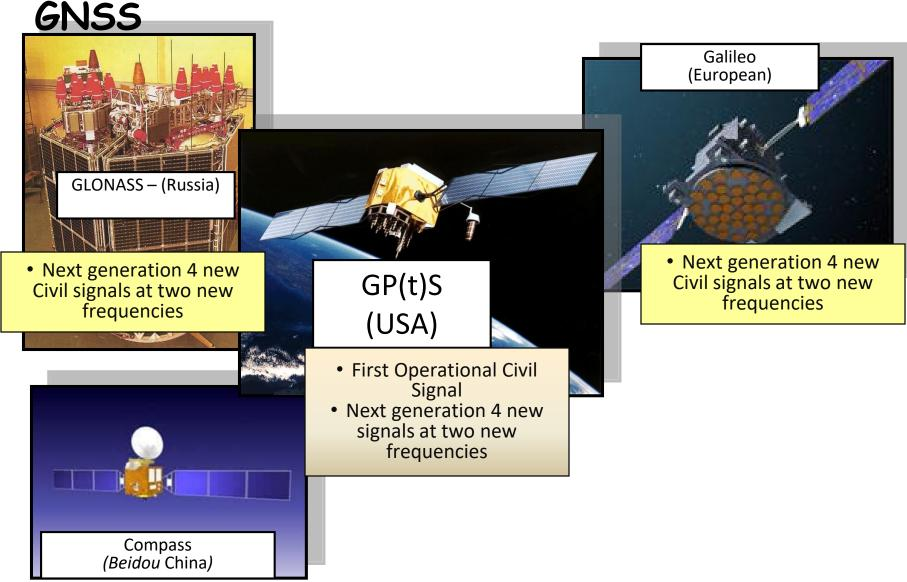
and Power

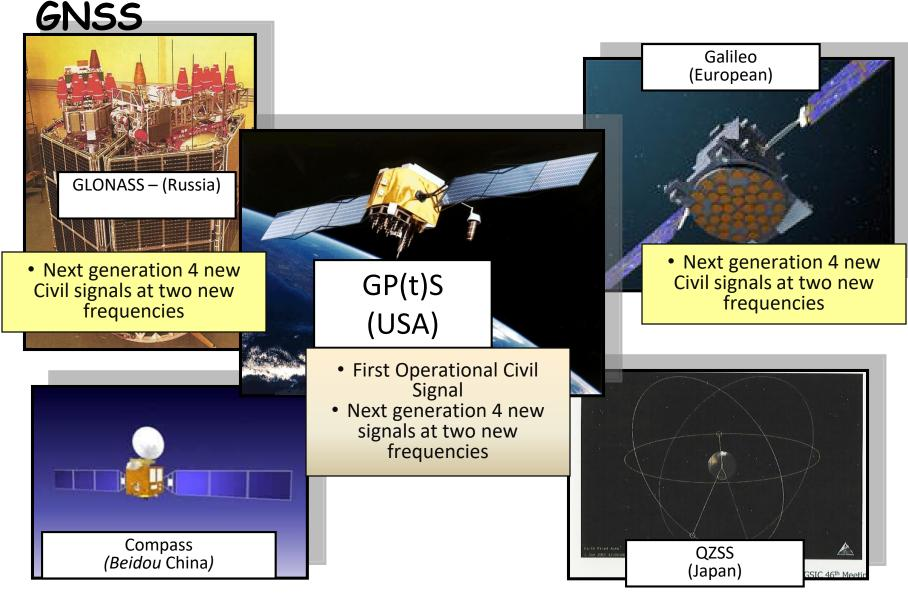














10 New Civil Signals -

(Including L5 and a new International Signal called L1C)

 This will provide Interchangeability for <u>All Navigation Satellite Signals</u>

• And there will be over 60 satellites on orbit!

Result: Even Better Accuracy, Availability





#### A glimpse of the Future?

The World's First Self-Driving Semi-Truck Hits the Road (May 2015)

- "The Freightliner"
- Daimler-Benz <u>Prototype</u>
- GPS plus
- Stereo Camera Reads Lanes
- Short and Long Range Radars



#### Future: My Three Current GPS Issues

- 1. FCC attempting to place high-powered signals in an adjacent frequency band
  - Shown to be harmful
  - Extensive Opposition

#### Future: My Three Current GPS Issues

- 1. FCC attempting to place high-powered signals in an adjacent frequency band
  - Shown to be harmful
  - Extensive Opposition
- 2. ITAR restrictions on well-known, multi-element A/J enhancements.
  - Can enable integrated receivers to be virtually jamproof
  - First demonstrated 45 years ago


#### Future: My Three Current GPS Issues

- 1. FCC attempting to place high-powered signals in an adjacent frequency band
  - Shown to be harmful
  - Extensive Opposition
- 2. ITAR restrictions on well-known, multi-element A/J enhancements.
  - Can enable integrated receivers to be virtually jamproof
  - First demonstrated 45 years ago

#### 3. Lagging in GPS system development

- E.g. laser cross links, operational L5
- Need an affordable, proliferated MEO design to reduce physical vulnerability
- L5 signal operational

FAA Annual Evaluation: the global availability based on PDOP less than six for CONUS was 99.9996% (less than 2.5 minutes/year)



FAA Annual Evaluation: the global availability based on PDOP less than six for CONUS was 99.9996% (less than 2.5 minutes/year)

#### General William Shelton

Recently Retired
CMDR US Space Command

"Chief Steward of GPS for the World"





FAA Annual Evaluation: the global availability based on PDOP less than six for CONUS was 99.9996% (less than 2.5 minutes/year)

#### General William Shelton

Recently Retired
CMDR US Space Command

"Chief Steward of GPS for the World"







Current Operators



FAA Annual Evaluation: the global availability based on PDOP less than six for CONUS was 99.9996% (less than 2.5 minutes/year)

#### General William Shelton

Recently Retired CMDR US Space Command

"Chief Steward of GPS for the World"



#### Current Operators

LCol Robert Wray
2<sup>nd</sup> Space
Operations Squadron
(GPS) Cmdr.





"mission will include safeguarding civil Position, Navigation and Timing signals". (Sept. 2022)

#### So, about 50 years ago, GPS weathered the Protracted Storm (1972 to 1978)



# Thank you! Questions?