
C4ADS innovation for peace



GNSS Spoofing – A Technology Re/evolution

DECEMBER 2018

US National PNT Advisory Board



Seconds, Minutes

Weeks +

Spoofing?




Spoofing Demo June 2012

University of Texas, Austin

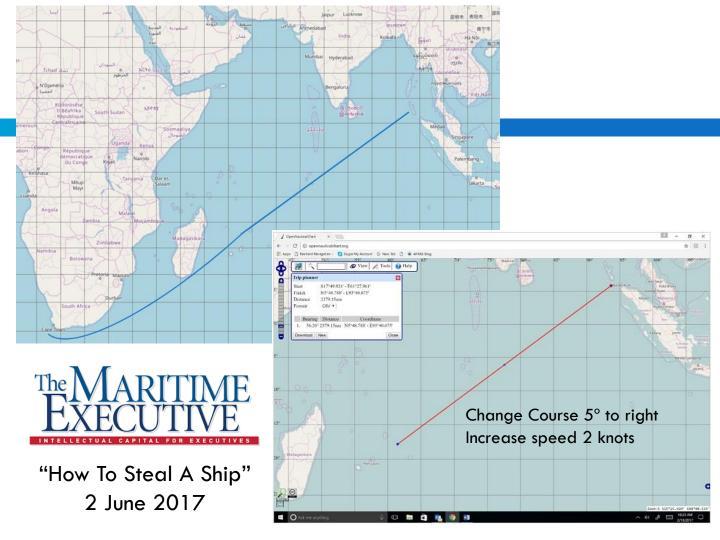
Prof Todd Humphreys

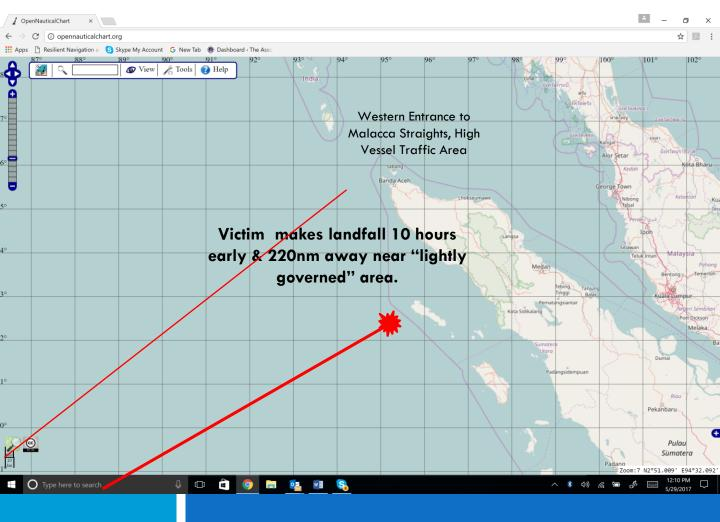


Spoofing Demo June 2013



https://www.youtube.com/watch?v=ctw9ECgJ8L0






Tutorial – Build Your Own GPS Spoofer December 2015



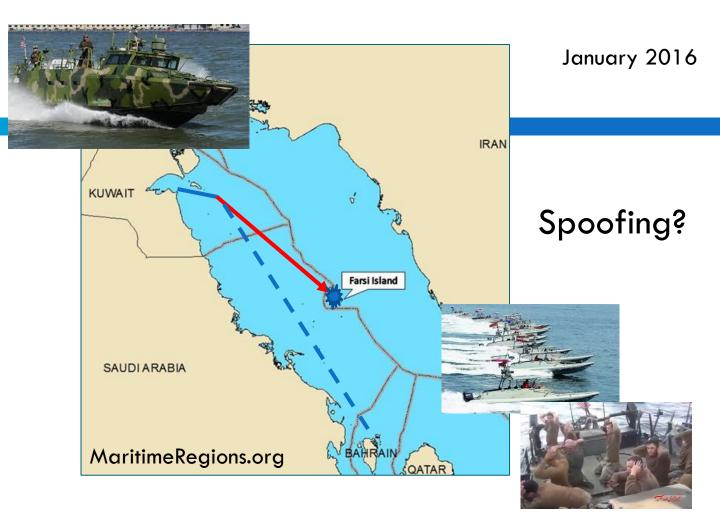
Hackers Convention Las Vegas



First Open Source Spoofing Report in U.S. December 2015

DHS: 'Drug Traffickers Are Spoofing Border Drones' – Defense One

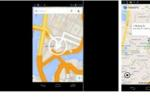




Pokémon Go –

Location Deception for All

| | T. | | |
|---|---|----------------|----------------|
| | Fake GPS GO Location Spoofer Free | | |
| E | IncorporateApps Entertainment | | ★★★ ± 92,452 ≛ |
| | Contains Ads Vou don't have any devices. | | |
| | | Add to Wishlis | t Install |



A recent update to 'Google play services' from June 2018 changed a few things-read the FAQ on ho to uninstall updates!

We assembled a FAQ list so please read it carefully before emailing us or adding a review. It has all your questions answered. If you still need help - send us an email!

Phone App



Software Defined Radio

July 2016

June - July 2016

Lifestyle Culture Travel Education Business His

Why is the Kremlin 'transporting' GPS users to Vnukovo airport?

LIFESTYLE OCT 24 2016 YEKATERINA SINELSCHIKOVA RBTH



September 2017






Unless specifically stated, the mention of any company, organization, individual, or other entity in this document or any attachments thereto does not imply the violation of any law, statue, or international agreement, and should not be construed as such.

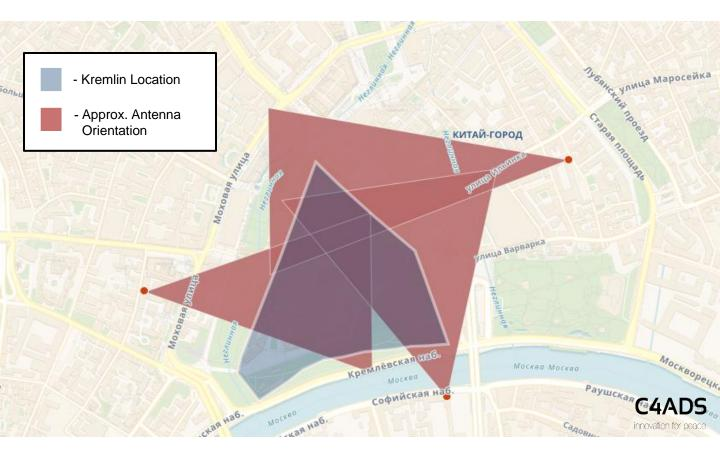




June 2016: First Public Reports of GNSS Spoofing Near Kremlin



C4ADS innovation for peace



Unless specifically stated, the mention of any company, organization, individual, or other entity in this document or any attachments thereto does not imply the violation of any law, statue, or international agreement, and should not be construed as such.

The Moscow Times


Oct. 21 2016 - 03:10

The Kremlin Eats GPS for Breakfast

Why geolocation in central Moscow has become a real headache

October 2016

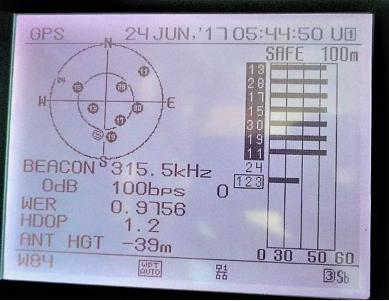




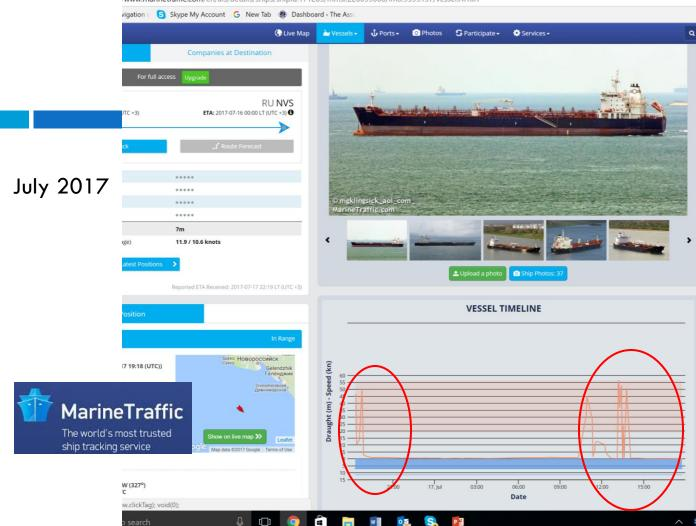
According to AIS: all ships in the area are next to each other. There were actually no radar echo there. Δ

June 2017, M/V Atria

Images CAPT Gurvan LE MEUR Motor Vessel Atria




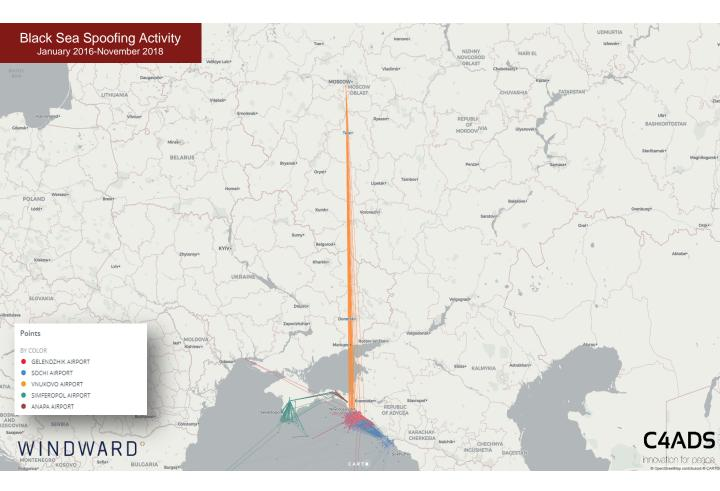
/www.marinetraffic.com/en/ais/details/ships/shipid:171285/mmsi:226099000/imo:9595137/vessel:ATRIA



← → X © https://www.marinetraffic.com/ee/ais/details/ships/shipid:756061/mmsi:636016128/imo:9588158/vessel:WHITE_MOON 🗰 Apps 🗋 Resilient Navigation 🛛 Skype My Account 🔓 New Tab 🐞 Dashboard - The Ass MarineTraffic 🚱 Reaalajas kaart 🛛 🎍 Vessels -🕁 Sadamad - 💿 Pildid 🛛 🖸 Participate - 🔅 Teenused -FIF EG SKT RU NVS ATD : 2017-06-28 22:37 LT (UTC +2) ETA: 2017-07-15 08:00 LT (UTC -3) July 2017 Distance Travelled Total Veyage Distance 9.5m Drinight 13.4 / 7.4 knots Salvestanid kiinis (Suurim / Keskmine) VESSEL TIMELINE 17-07-17 19:23 UTC end 6.00 knots d range (avg max) 4.92-42.60 km g/x 9.50 m ught 17.22 m ← → C ① https://www.marinetraffic.com/ee/ais/details/ships/shipid:214167/mmsi:240966000/imo:9531545/vessel:PROVIDENCE 🔢 Apps 🕒 Resilient Navigation 🛛 🔕 Skype My Account 💪 New Tab 🐞 Dashboard < The Ass MarineTraffic Regalaias kaart 🕁 Sadamad • 💿 Pildid 🗳 Participate • 🔅 Teenused • ۹ MMSE 240966000 Deadweight: 6450 t Kõne märze: SVAW2 Length Overall x Breadth Extreme: 103m × 16m Linn: Greece (GR) Ehitamisaasta: 2009 Olek: Artise AIS Vessel Type: Tanker Date PRINOS KAVALA (GR) RU NVS ATD : 2017-07-06 08:36 LT (UTC +3) ETA: 2017-07-16 22:00 LT (UTC +3) 0 Distance Travelled Total Voyage Distance AVIN International S.A. Time to Destination ineTraffic.com Sm Draught Salvestatud kiirus (Suurim / Keskmine) 10.1 / 9.4 knots 3 MarineTraffic VESSEL TIMELINE Position Received: 2 minutes ago (2017-07-17 19:45 (UTC)) The world's most trusted Vessel's Local Time: 2017-07-17 22:45 (UTC +3) Ala: BSEA - Black Sea ship tracking service Latitude / Longitude: 44.14749* / 37.41941* Olek: Underway Using Engine Künse/Kurss: 0.9kn / 2019 Tuul: 15 knots Wind direction: NW (331*) Temperatuur: 26°C Date Kohalik ang Ang (UTC) MyTime Diff - Speed 📃 Draught

ttps://www.marinetraffic.com/ee/photos/of/ships/shipid:214167/ship_name:PROVIDENCE#220947





Unless specifically stated, the mention of any company, organization, individual, or other entity in this document or any attachments thereto does not imply the violation of any law, statue, or international agreement, and should not be construed as such.

Ships at Gelendzhik Airport

С/Т "ВИНОГРАДАРЬ-

C/T "BETEPAH" Gelendzhik Airport

0

0

0

0

0 0 0

 \circ

o Mooring, gree

C

 \bigcirc

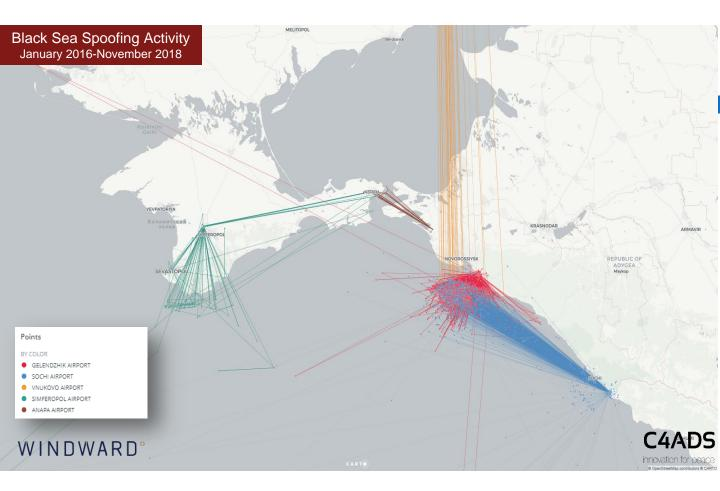
Ŕ

GOLUBAYA BUKHTA

Mooring area

SOLNTSEDAR

WINDWARD°



Unless specifically stated, the mention of any company, organization, individual, or other entity in this document or any attachments thereto does not imply the violation of any law, statue, or international agreement, and should not be construed as such.



Moldovka

A-149

A-149

Chernovitskava.st

Sochi International Airport

O Mooring area

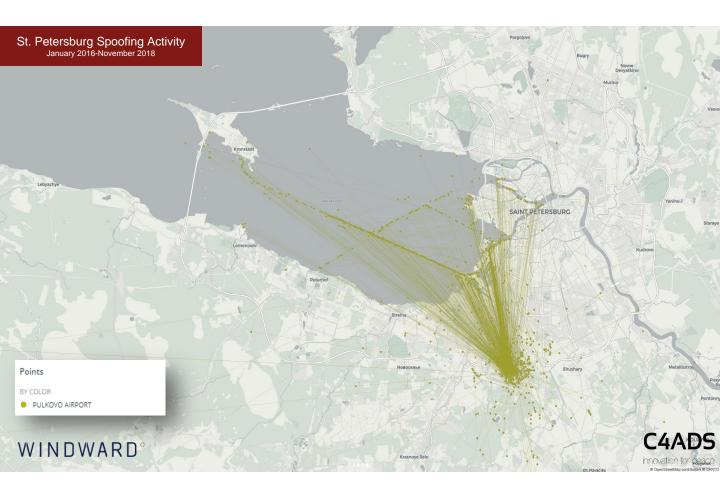


MiraS

Naspingo St

MovaSt

A-147



Unless specifically stated, the mention of any company, organization, individual, or other entity in this document or any attachments thereto does not imply the violation of any law, statue, or international agreement, and should not be construed as such.

Ships at St Petersburg Airport

Streina

Rrasnoselskiy rayon

Volodarskaya

WINDWARD°

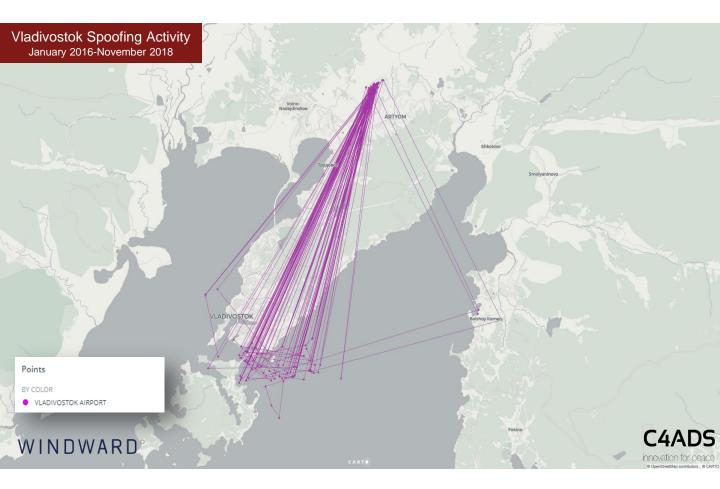
Google Earthselve

mage Landsat / Copernicus

Rirovskiy rayon

Staro-Panovo

Moskovsky Di




Unless specifically stated, the mention of any company, organization, individual, or other entity in this document or any attachments thereto does not imply the violation of any law, statue, or international agreement, and should not be construed as such.

Accidental GPS Spoofing Nails Cell Phones in Portland



Oct 2017



Easily Spoofing Them All at Once – Inside GNSS

June 2018

Next Level of Danger

"All Your GPS Are Belong to Us"

Spoofing GPS & Maps



Virginia Tech & UEST China July 2018




'GPS Hackers could send weapons to wrong target.' 17 Oct 2018

Russia claims US spoofed drones to attack base.

25 Oct 2018

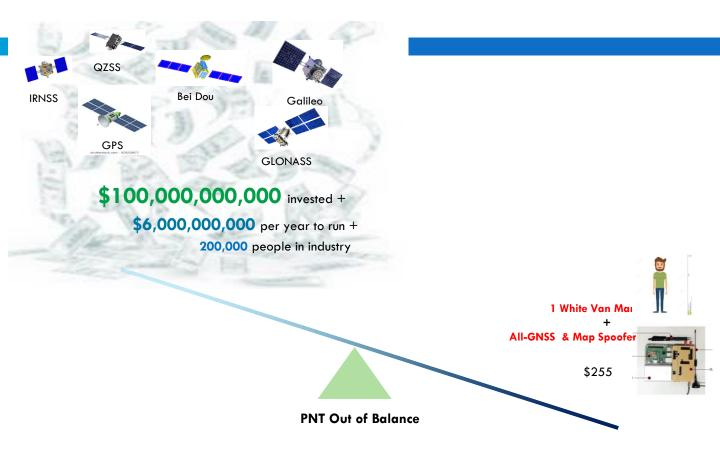


Spoofing — Cost \downarrow Capability \uparrow Ease of use \uparrow



Jul 2018

"GNSS alone is insufficient for Safety of Life and other critical applications" – European Union



What to Do?

- Protect GPS Signals
 - Interference detection
 - Enforcement
- Toughen Users & Equipment
 - Anti-jam, anti-spoof
 - Standards, requirements, costs
- Augment w/other signals & sources
 - US Govt Announcements 2008, 2015 "eLoran"





4 December 2018

National Timing Security and Resilience Act of 2018

(part of Frank LoBiondo Coast Guard Authorization Act of 2018)

Global Disruption Monitoring Potential from Low Earth Orbit

- Global situational awareness
- Near real time
- Ability to alert users



• Special benefit to aviation and maritime

Encourage further research and publications



The Resilient Navigation and Timing Foundation is a 501(c)3 scientific and educational charity registered in Virginia www.RNTFnd.org