

# Department of Homeland Security (DHS) GPS Interference Detection and Mitigation (IDM) Program

#### **Chief Brian Penick**

**GPS Information Analysis Team U.S. Coast Guard Navigation Center** 

#### John Merrill

DHS PNT Program Manager
Office of Applied Technology Geospatial Management Office



U.S. Department of
Homeland Security
United States
Coast Guard



## **Topics of Discussion**

- Governance
- Existing/Emerging Threats Assessments
- Patriot Watch A National Capability
  - Critical Infrastructure Key Resources
  - CONOPS Development
  - PNT Incident Portal/Central Data Repository
  - National Sensor Capability initiatives







#### **US DHS IDM Mandates**

- Collect, analyze, store, & disseminate interference reports from all sources to enable appropriate investigation, notification & enforcement action.
- Coordinate United States domestic capabilities to identify, analyze, locate, attribute, & mitigate sources of interference to GPS & its augmentations systems.
- Develop & maintain capabilities, procedures & techniques, & routinely exercise civil contingency responses to ensure continuity of operations in the event that access to GPS signal is disrupted or denied.







#### **US DHS IDM Initiatives**

- <u>DATA</u>: Collect, analyze, store, & disseminate interference incidents from all reporting sources
- <u>TOOLS</u>: Coordinate US <u>domestic</u> capabilities to identify, analyze, locate, attribute, & mitigate sources of interference to the GPS & its augmentations
- <u>ACTION</u>: Develop & maintain capabilities, procedures & techniques, & routinely exercise civil contingency responses to ensure continuity of operations in the event that access to GPS signal is disrupted or denied







## **Existing/Emerging Global Threats**



GPS and GSM Jammer

Links between Criminal & Terrorist activity are indisputable

#### GPS Navigation Devices Can Be Duped

In safethers, they are a set of the second s

It's an uncomfortable question, but one that a group of Cornell researchers have considered with their research into "specifing" GPS receivers.

GPS is a U.S. <u>navigation</u> system of more than 30. Petagetry satellites clothly Earth wike a day in specific critic. Years the petagetry critic. Years the petagetry critic. Years the petagetry critical to receive on land, sex and 11 air to calculate their exact hostions. "Spooting," a not-current critical term first control in the receiver community, is the transmission of take GPS signals that recovere accept its authentic error.




Tage Himphays, right decisions with Paul Pirone, left, and Mark Palet how a GPS section contemporate, "barried or the researches years at Cornet. Petent Served Ut versity Obstantials."





to:

Aug 08, FCC cites Colorado business for selling GPS jammers to counter GPS vehicle trackers



WA Post Aug 08

#### Police Turn to Secret Weapon: GPS Device

A Sky Hambarn Enductor his Shiff Hotel

Someone vas situatione waren in Painta: County and Alemachia graiting them from helitad and sometimes punching and molecting them helior raming own. After logging 11 cases in startouthe, point fiandly identified in support.

Direct Lee Soltz Jr., who had served 17 years in prices for rene. Bred seep fit or time serges. To the use out if Folks was the passition, policy poided out-more server weapon. They put a Chehal Testitioning System device on Folks's san, which as lowed them to track his souvements to track his souvements.

Folice stirl thry some conglit Feltz drugging a woman into a wooded ores in Eule Church. After his arrost on Peb. 5, the String of assemble suddeally stopped. The break in the care reflect largest on a crime lighting tool they would rather out discuss.

We don't really want to give any risks on how we use it on an investigative tool to help the had gogs, said Officer Shelley Buderisks a flaving police spotentium and it is an investigative tool for us, and it is a very new investigative tool.

haruss the country police are using GPS devices to state three chiral depth of the country for the country of t

See CPS DEVICES, A12, 6 J. J.



**UNCLASSIFIED** 

Are Scrutinizing

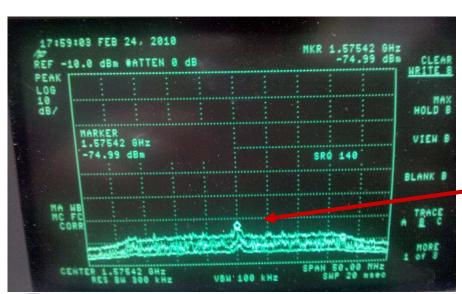
U.S. Department of Homeland Security United States Coast Guard

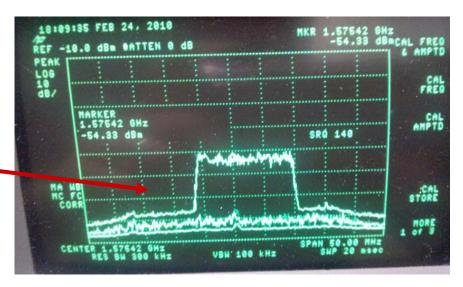




#### **US Government Measurements**

Wideband RFI Source measured occupying approximately 20 MHz – 5 MHz below L1 and 15 MHz above L1.





Normal L1 passband Spectrum when RFI Source is not present.

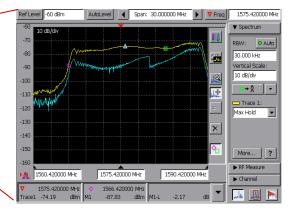






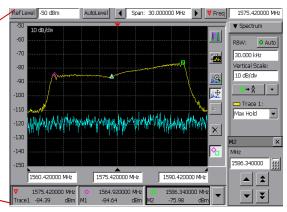
## **US Government Finding**





RFI source "Locked-on" and pursued.





On Site ON-OFF tests confirms **GPS RFI source.** 









# Regulations in the U.S.

U.S. Federal statutes and regulations generally prohibit the manufacture, importation, sale, advertisement, or shipment of devices, such as jammers, that fail to comply with FCC regulations.







# Regulations in the U.S.

# U.S. Federal Statutes – Communications Act

- 47 U.S.C. § 301 Unlicensed (unauthorized) operation prohibited
- 47 U.S.C. § 333 Interference to authorized communications prohibited
- 47 U.S.C. § 302a(b) Manufacturing, importing, selling, offer for sale, shipment or use of devices which do not comply with regulations are prohibited







# Regulations in the U.S.

## **Telecom Agency Rules - FCC**

- 47 C.F.R. § 2.803(a) marketing is prohibited unless devices are authorized and comply with all applicable administrative, technical, labeling and identification requirements.
- 47 C.F.R. § 2.803(e)(4) marketing is defined as "sale or lease, or offering for sale or lease, including advertising for sale or lease, or importation, shipment, or distribution for the purpose of selling or leasing or offering for sale or lease."







## **US CONOPS Development**

- Critical Infrastructure Key Resources (CIKR) Study:
  - Dependency on GPS
  - Impacts and Priorities
  - Tools to Mitigate Vulnerability Gaps
  - Tests on Vulnerabilities To Measure Effective Mitigation Tools
- US Government Command Post Exercises
  - Exercise Interagency checklist with clear lead, supporting authorities and incident ranking criteria
  - Exercise Multi-agency collaborative environment for shared situational awareness
  - Further Exercises w/greater complexity, scope, & interaction with extended government capabilities
- Draft early 2011







#### **CIKR Sectors**



Agriculture and Food



**Banking and Finance** 



Chemical



**Commercial Facilities** 



Communications



**Critical Manufacturing** 



Dams



**Defense Industrial Base** 



**Emergency Services** 



Energy



**Government Facilities** 



**Healthcare and Public Health** 



Information Technology



National Monuments and Icons



Nuclear Reactors, Materials and Waste



Postal and Shipping



**Transportation Systems** 



Water

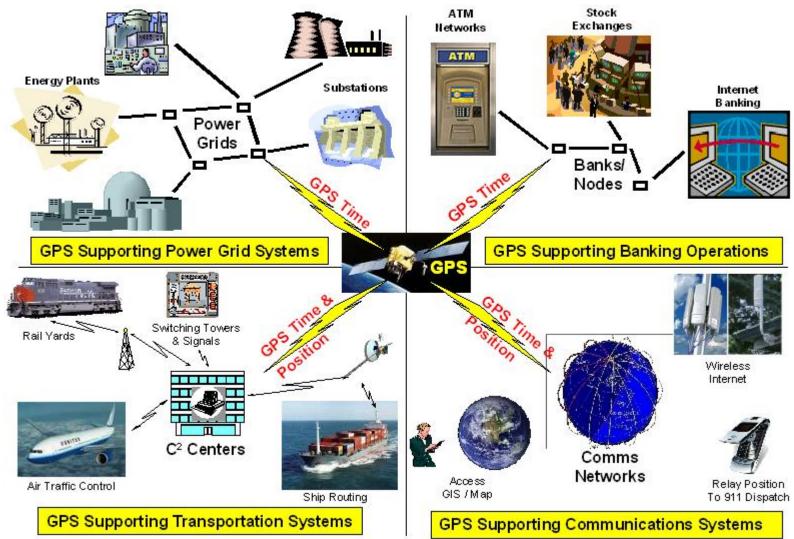


**UNCLASSIFIED** 





## **Extent of GPS Dependencies**



**UNCLASSIFIED** 

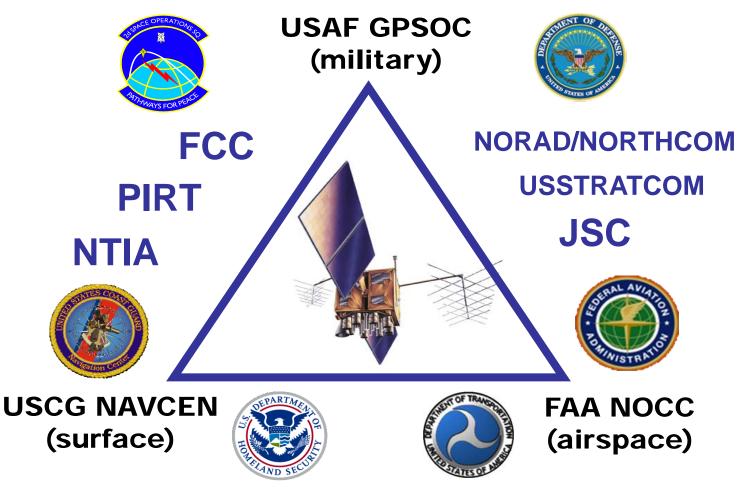


U.S. Department of Homeland Security **United States** 



### **The GPS Triad**

**Joint GPS User Support Service** 





Homeland Security **United States** Coast Guard





## **GPS Civil Performance**

- The TRIAD uses DOD developed tools to predict GPS performance impacts due to satellite constellation status
- Enables prediction of Horizontal Dilution of Precision (HDOP); measure of surface user accuracy.
- HDOP out of tolerance (more than 6) triggers a coordinated regional user notification (Notice to Airman (NOTAM) or Notice to Mariners (NTM).





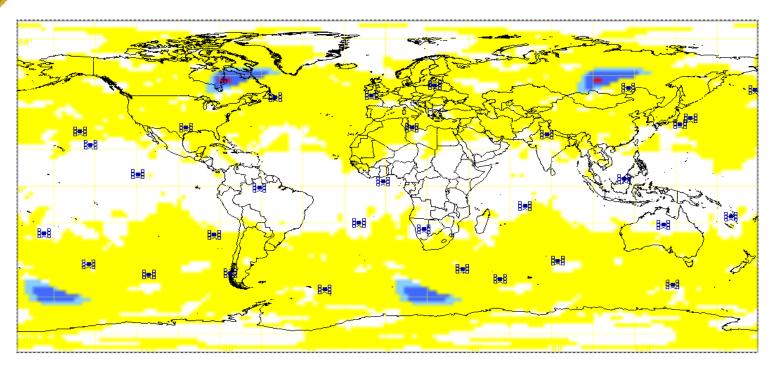


# STATES COAST OF

#### **NAVCEN DAILY SYSTEMS BRIEF**

**GPS HDOP** 

Prediction 16 AUG 2010



Contour Legend			
Metric: HDOP Max	Scenario: 16AUG10	Latitude Increment: 02° 00'	■ > 12.0 □ 0.0 - 2.0
Production Date: 08/15/2010 20:44:4	4 Route: World - 4 channels	Longitude Increment: 002° 00'	9.0 - 12.0
Almanac File: 227.AL3	Start Time: 16 Aug 2010 00:00:00Z	Number of Channels: 4	6.0 - 9.0
SOF File: 2010_225_214929_v02	End Time: 16 Aug 2010 23:59:00Z	Mask Angle: 5°	4.0 - 6.0
PSF File: N/A	Altitude: 0 ft HAE	Signal Modulation: BPSK	2.0 - 4.0
PRN: 25 Outage: 28 May 2010 03:00:00 to Until Further Notice			

UNCLASSIFIED

UNCLASSIFIED







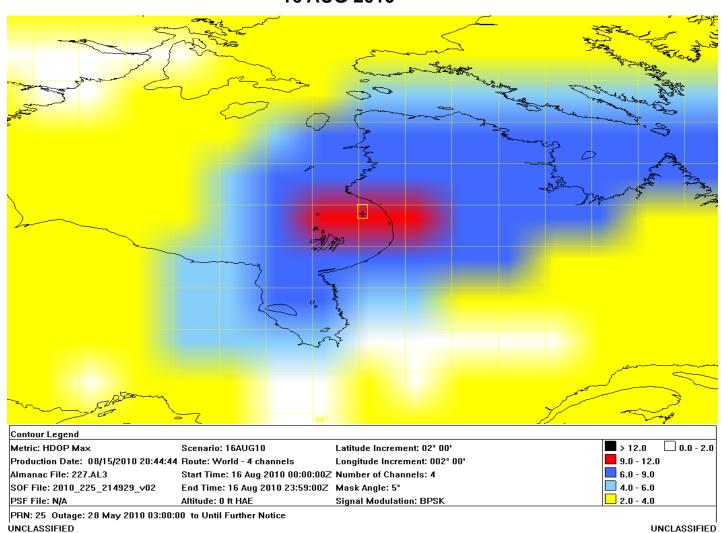
#### **UNCLASSIFIED**

## STATES COAS

#### **NAVCEN DAILY SYSTEMS BRIEF**

**GPS HDOP** 

Prediction 16 AUG 2010





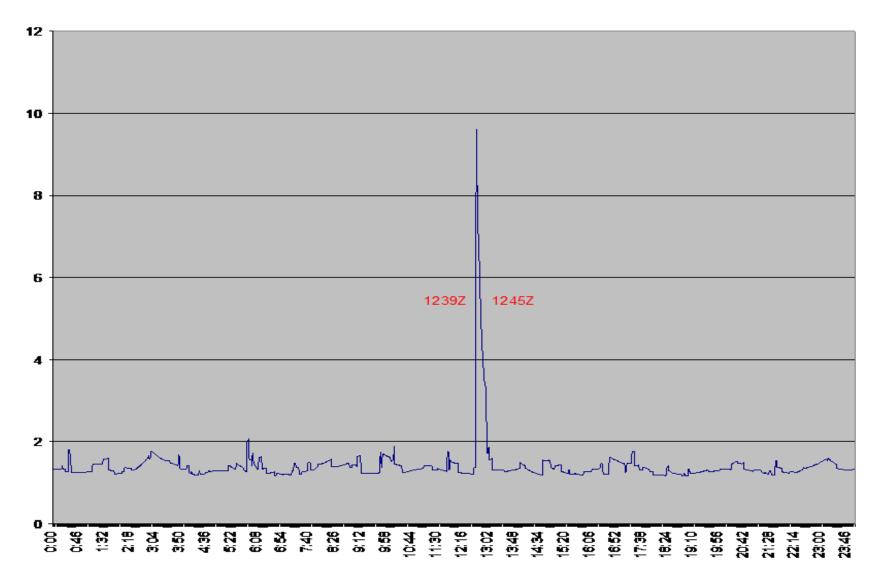
**UNCLASSIFIED** 

U.S. Department of Homeland Security **United States Coast Guard** 



#### **UNCLASSIFIED**

#### **Hudson Bay**







## **Central Data Repository Requirements**

(Policy Derived Qualitative)

- Central Interference Reporting database for all PNT incidents
- Encompass process and functions for detection validation, investigation, assessment, corroboration of PNT incidents
- Automated dissemination of data and reduce PNT incidents information distribution delays for decision support
- Mechanisms for cataloging PNT applications and associated vulnerabilities to interference
- Employ information assurance components and processes to protect database
- Assure the integrity of PNT incidents and sensors





#### Secure User Authentication

#### PNTIP -> Login Login Email: Password: Log In Change Password? Lost Password? For Account information, contact your respective Sys Admin Warning: This is a Federal Aviation Administration (FAA) computer system, 1370,79a. This computer system, including all the related equipment, networks and network devices (specifically including Internet access) are provided only for authorized U.S. Government use. FAA computer systems may be monitored for all lawful purposes, to ensure that their use is authorized. for management of the system, to facilitate protection against unauthorized access, and to verify the security of this system. During monitoring, information may be examined, recorded, copied, and used for authorized purposes. All information, including personal information, placed on or sent over this system may be monitored. Use of this FAA computer, authorized or unauthorized, constitutes consent to monitoring of this system. Unauthorized use may subject you to criminal prosecution. Evidence of unauthorized use collected during monitoring may be used for administrative, criminal or adverse action. Use of this system constitutes consent to monitoring for these purposes.





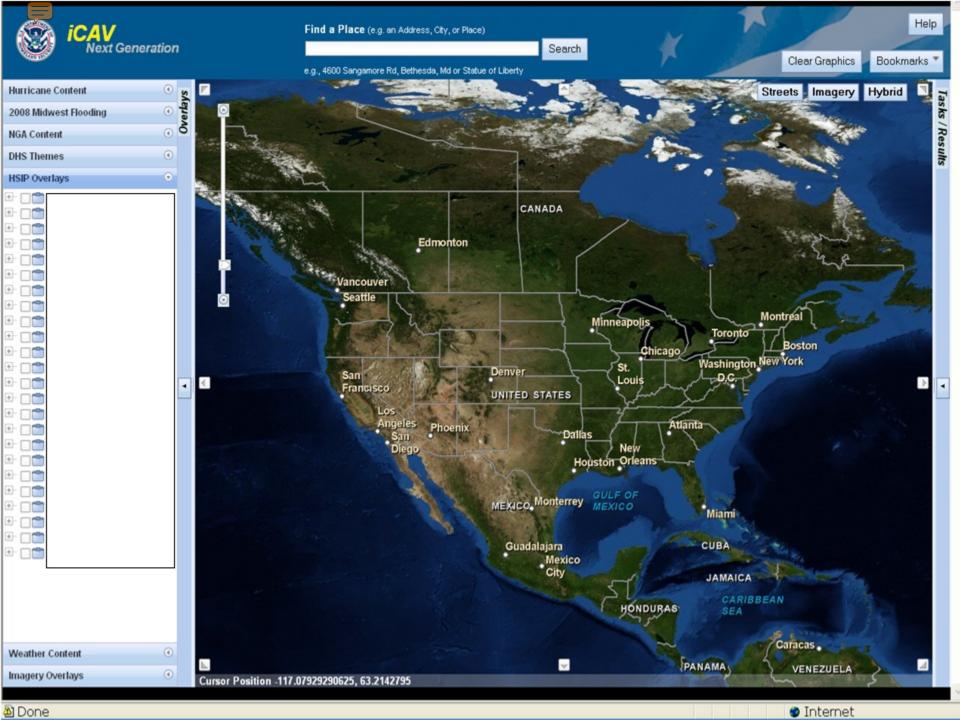


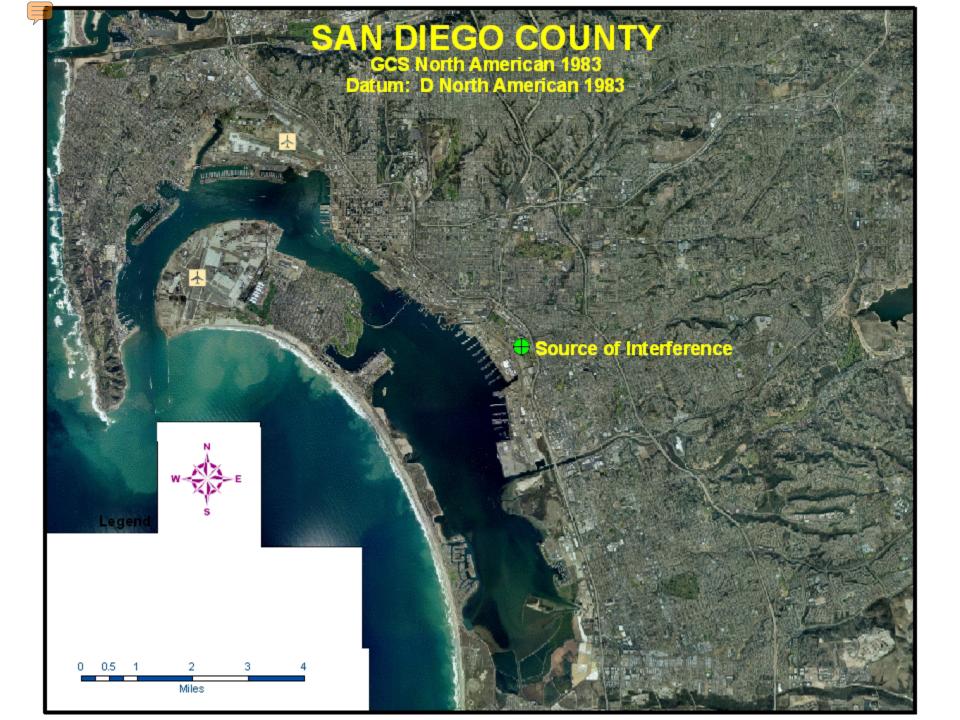
## **Central Data Repository**

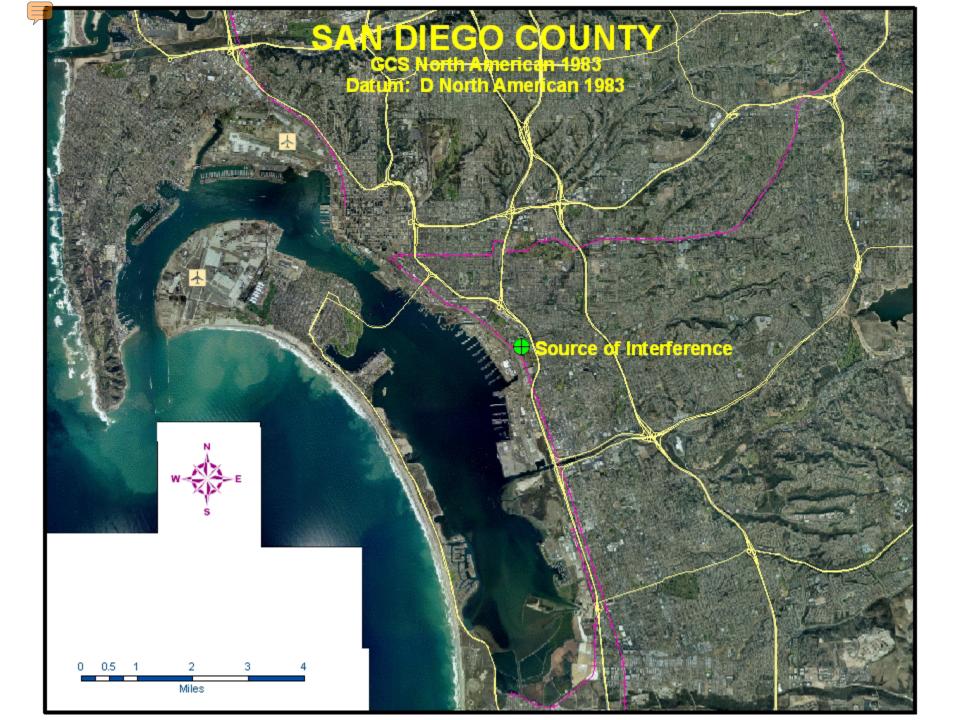
- Baseline Requirements Cost control, use existing architecture
- Designed Leverage Modeled based on the FAA Spectrum Engineering Tracking System (SETS)
- Visual Operational Picture Integrated Common Analytical Viewer (iCAV)
  - Geospatial enabling/visualization tool
  - Integrates multiple geospatial data sources from a centralized geospatial data warehouse
  - Based on the Environmental Systems Research Institute's (ESRI) suite of products.

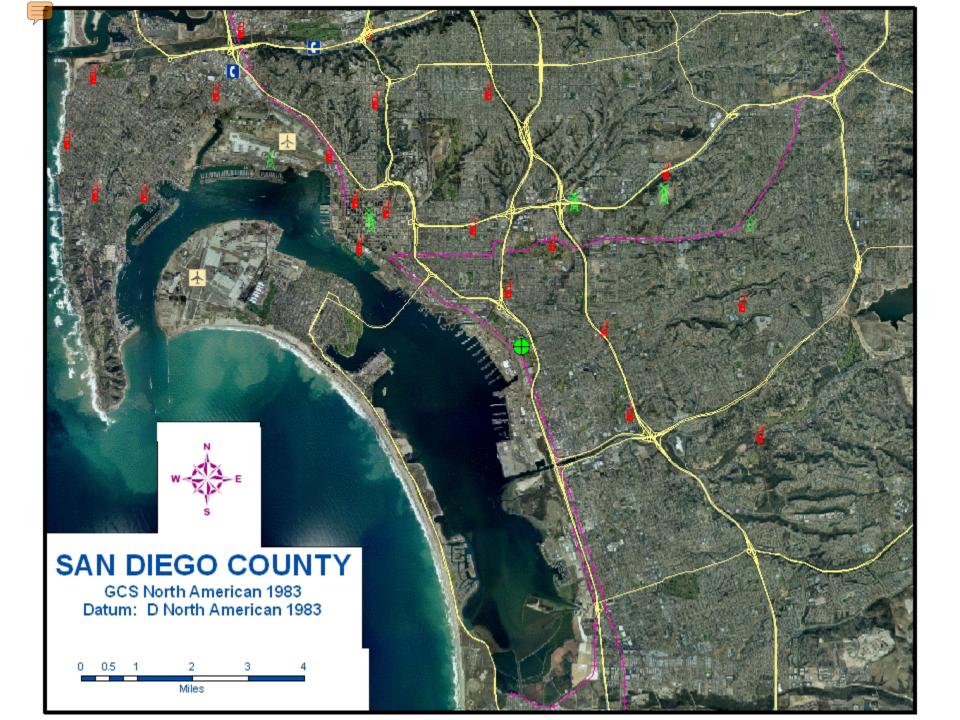


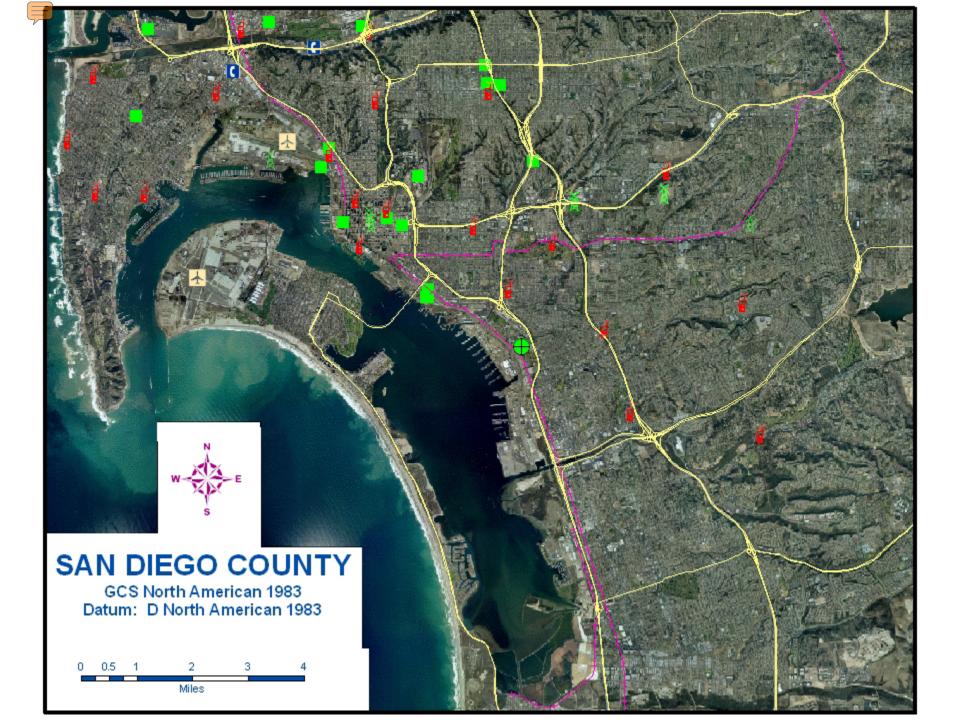


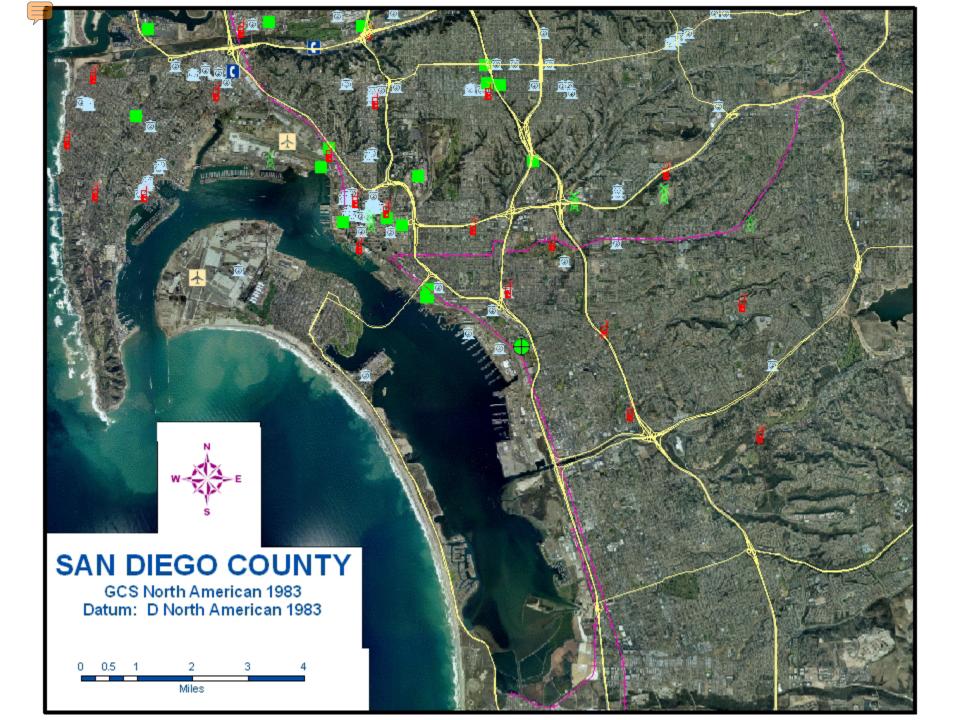


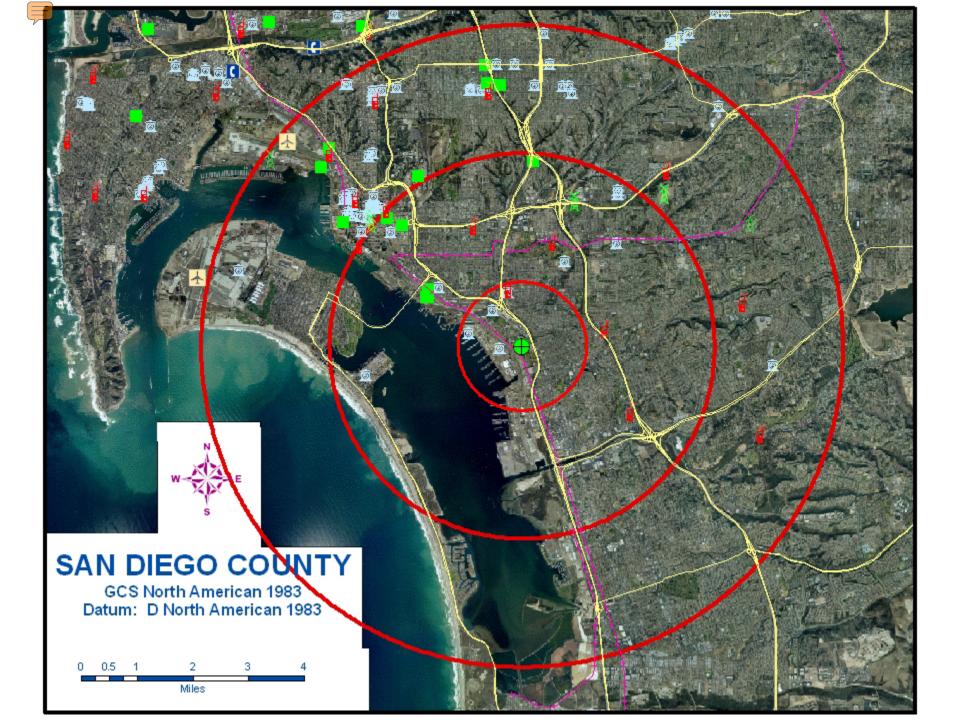














## **Patriot Watch System**

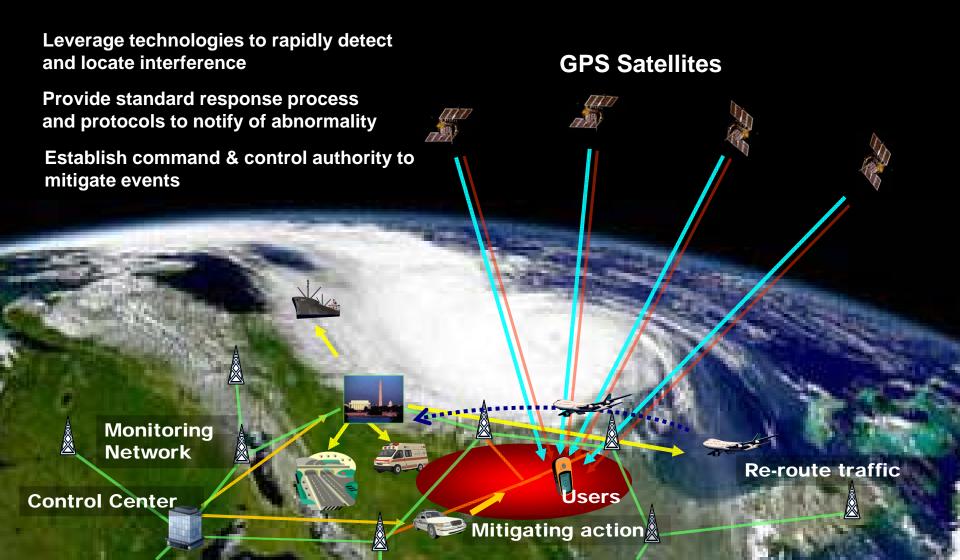
- System-of-Systems approach to provide real-time monitoring (preparedness), location & notification (response) of GPS interference for protecting the Nations CIKR Sectors.
  - Designed with government & commercial hardware
  - Persistent monitoring yields situational awareness
  - Timely response to anomalies
  - Sensor placement based on PNT CIKR Criticality
  - Remains operational when GPS systems is "stressed"
- Collective Effort by various USG entities
- Significant Cost and Risk reduction by taking full advantage of mature, existing systems





## Patriot Watch - Concept

National capability to detect & mitigate GPS interference INCONUS, supporting PNT and CIKR resilience





# **QUESTIONS?**

brian.penick@schriever.af.mil

703-313-5930

John.Merrill@dhs.gov

202-447-3731



