

## Indoor Positioning Based on Wireless LAN

Per Høeg

DTU Space, Technical University of Denmark (DTU), Denmark



Next generation wireless systems will supply mobile users with a range of new services, which will require a set of technological advancements in the present platform levels and services. Requirements will emerge among others in improved reliable *time and location estimation*, which will be the integrated backbone information in the multitude of new services and security structures. The field of *wireless location* is an important public safety feature, which may add many new applications to future wireless mobile systems.

#### Global Navigation Satellite Systems (GNSS) are nowadays the technique for

*outdoor location estimation*, orientation-direction assistance and land surveying, offering high accuracy, having a constantly decreasing implementation cost.

The multitude of new GNSS signals for civil and restricted users will give an opportunity to apply the combined information from many satellite systems with the network based solutions from mobile terminals.

#### • Cellular networks can also be used to acquire *indoor location estimates* in places where the

satellite signals are obstructed. The positioning can be based on the cellular network (triangulation, angle-ofarrival) or on an assisted GPS approach (A-GPS), where data is provided over the cellular network in order to increase the availability of GNSS positioning.

**Present and future cellular networks** will support many alternative short-range wireless communications (Wireless Local Area Network (WLAN), GPRS, Bluetooth, WiMAX and Ultra Wide Band (UWB)), where an existing *infrastructure for indoor positioning* is becoming an important application and service. Combined with cooperative communication methods and capabilities future cellular networks will include the backbone information for indoor localization.



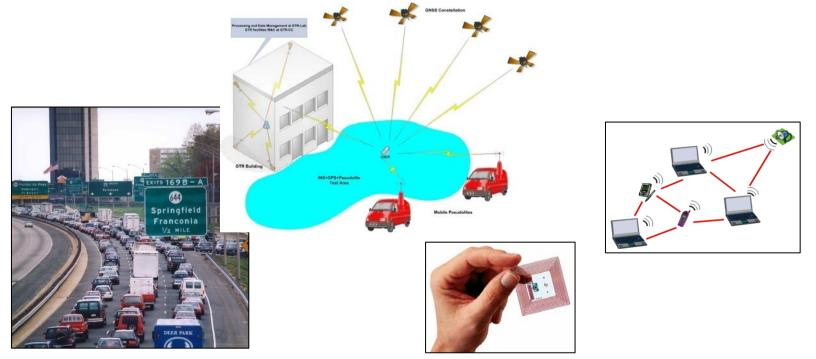
- Methods of localization using wireless LAN
- Identification of problem areas for indoor localization
- Cooperative communication
- Results of an indoor WIMAX localization experiment
- Summary



### **New Areas**

- Indoor and outdoor positioning and localization
- Geo-tagging
- Services-tagging
- Disaster management
- Security
- Environmental monitoring
- Traffic





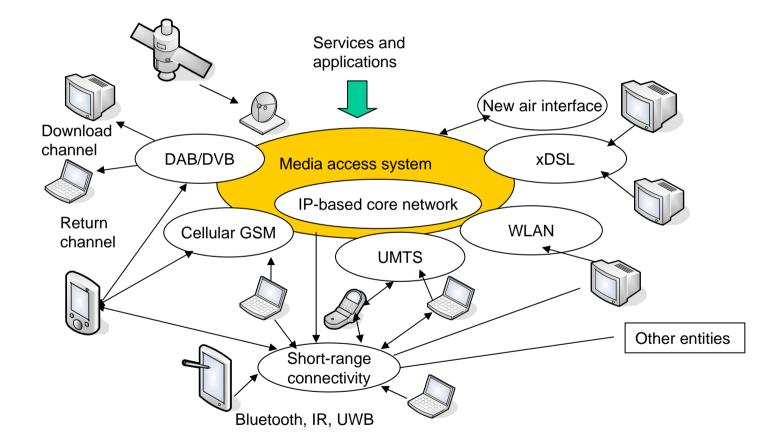


**Geolocation** has gained considerable attention over the past decade, especially since the FCC in 1996 passed a mandate requiring cellular providers in the USA to generate accurate location estimates for E-911 services.

Such a mandate has been extended also to the EU in 2003, where mobile positioning is considered even a more critical issue, due to the continually increasing mobile originated E-112 calls.

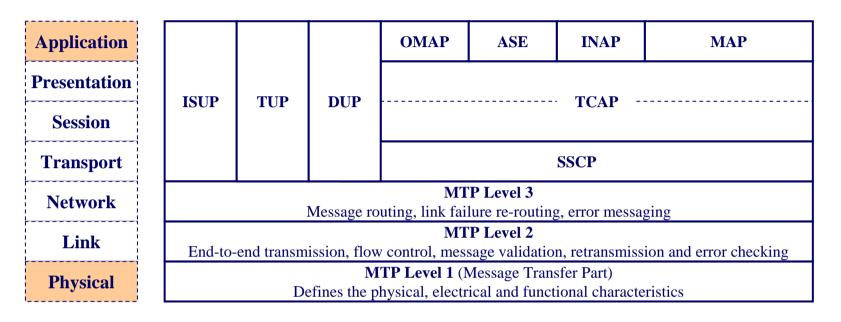
As a consequence, the research in the field of mobile positioning has been boosted as an important public safety feature, which can also add many other potential applications to future mobile systems.

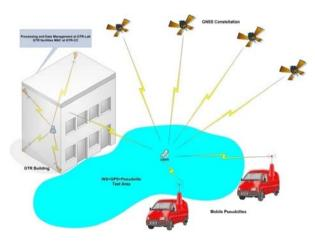


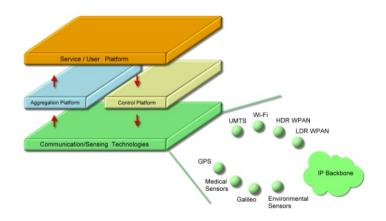




## **Protocols (OSI Levels)**



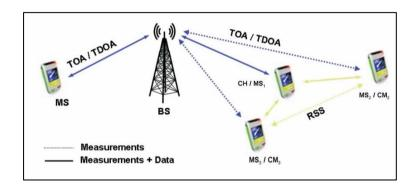


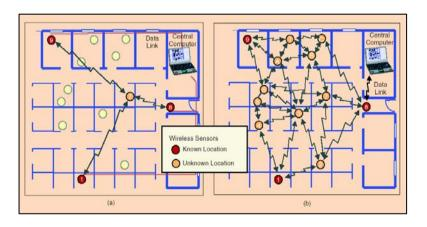


## DTU Cooperative Wireless Positioning

Next generation wireless systems will supply mobile users with a range of appealing services, which will require a range of technological improvements.

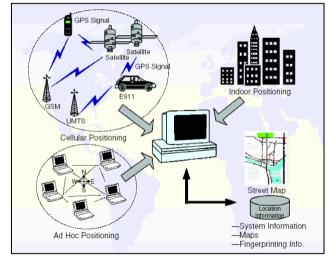
- **Cooperation** is usually defined as a coordinated effort to reach shared goals of a joint activity.
- Theoretical and experimental results show that cooperation in many cases is the optimal strategy for obtaining the highest yields.







## Wireless Localization



INDOOR	OUTDOOR (Positioning by satellite)
WLAN —CLIENT-BASED SYSTEM DESIGN —CLIENT-ASSISTED SYSTEM DESIGN	GPS —REQUIRES MINIMAL OBSTRUCTIONS —LONG ACQUISITION TIMES (30 s–15 min) —HAS TO BE SYNCHRONOUS
SENSOR NETWORK —LOCALIZATION WITH BEACONS —LOCALIZATION WITH MOVING BEACONS —BEACON-FREE LOCALIZATION	<ul> <li>—HIGH POWER CONSUMPTION AND HIGH UNIT COST A-GPS</li> <li>—MUCH MORE ACCURATE: ACCURACY OF 10–50 m CAN BE USED EVEN FOR INDOOR POSITIONING</li> </ul>
UWB —A PROMISING APPROACH FOR INDOOR GEOLOCATION —CAN ACHIEVE VERY ACCURATE SHORT DISTANCE ESTIMATION	

#### OUTDOOR CELLULAR NETWORK POSITIONING (STANDARD) OUTDOOR CELLULAR NETWORK POSITIONING (NONSTANDARD)

- GSM (WITH E-OTD)
- -ESTIMATION WITH 50-125 m OF ACCURACY
- —SLOW, ABOUT 5 s
- -SOFTWARE CHANGE IS NEEDED

CDMA/GPRS (WITH A-GPS)

-HANDSET NEEDS AN A-GPS RECEIVER

- -PROVIDES ENOUGH ACCURACY < 10 m
- WCDMA (WITH IPDL, TA-IPDL, OTDOA-PE)

- -REQUIRES CHANGES IN THE BASE STATION

#### CELLULAR ID

- -NO AIR INTERFACE NEEDED
- —ACCURACY DEPENDS ON SECTOR SIZE
- -ACCURACY CAN BE IMPROVED BY
- HYBRIDIZATION WITH OTHER METHODS
- SUCH AS CELL ID + RTT —ACCURACY CAN BE IMPROVED WITH
- OTHER METHODS

#### SMART ANTENNA TECHNIQUES -NO CHANGES IN THE HANDSET -CHANGES REQUIRED IN EACH BASE STATION -ZONING IMPLICATIONS OF ANTENNA CHANGES -NOT AS ACCURATE AS A-GPS IN MOST SITUATIONS -PROVIDE MORE ACCURATE ESTIMATION -NO CHANGE IN HANDSET, BUT SPECIAL ANTENNA AT THE BASE STATION IS REQUIRED HYBRID POSITIONING USING DATA FUSION -REDUCTION OF HANDSET HARDWARE COMPLEXITY HYBRID TOA/TDOA/AOA CAN IMPROVE ACCURACY -GPS + CDMA CAN IMPROVE ACCURACY AND COVERAGE PATTERN MATCHING FOR POSITIONING -ONLY SERVER BASE STATION REQUIRED -SOFTWARE SOLUTION WITH HARDWARE MODIFICATION



**TOA:** Arrival time of a signal transmitted on the forward link (downlink) or on the reverse link (uplink) between an Fixed Reference Point (FRP) (e.g., GPS satellite, BS, AP, sensor, etc.) and an Mobile Station (MS)

#### Methods for calculating TOA:

- If the clocks between the transmitting unit and the receiving unit are accurately synchronized, then the time delay is determined by subtracting the known transmit time from the measured TOA
- In asynchronous networks, a common practice is to use two-way (or roundtrip) TOA measurements. In this method, one element transmits a signal to a second element, which immediately replies with its own signal. At the first element, the measured delay between its transmission and its reception of the reply is twice the propagation delay plus a reply delay internal to the second element. This internal delay is either known, or measured and sent to the first element to be subtracted
- The state of the receiver clock (its bias compared with absolute time) can be considered to be an unknown parameter and included in the data fusion

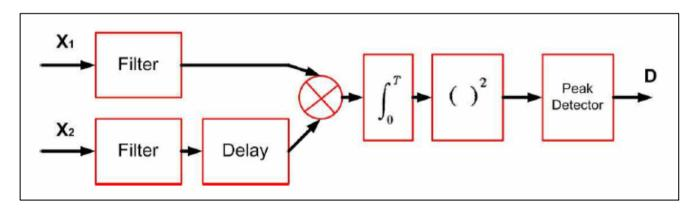
#### TOA is a standard technique in GNSS, but *not* in cellular networks.



**TDOA:** Difference in the arrival times of a signal transmitted between multiple FRPs and an MS

#### Method for calculating TDOA:

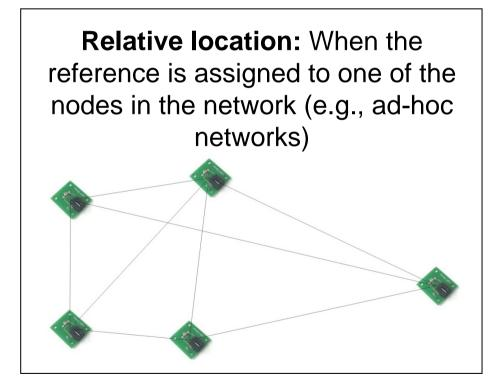
 Two reference points (FRP), which are assumed to be synchronized with each other (in case of BSs, this is done via GPS), transmit a signal to an MS. Then, the MS performs the cross-correlation of the two versions of the received signal, and the peak of the cross-correlation gives the value of TDOA

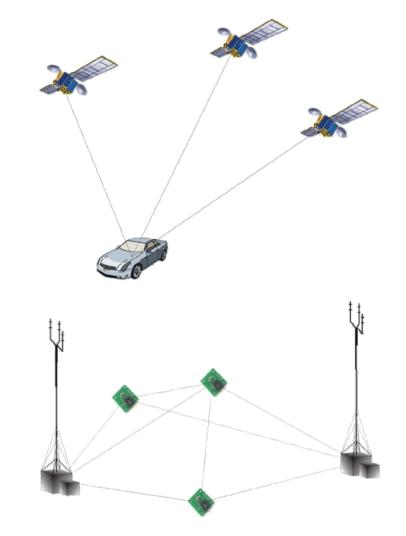


#### Standard technique in cellular networks (GSM and UMTS)



Absolute location: When there is a universal reference system – usually earth coordinates in terms of latitude and longitude







### AOA: Angle of arrival of a transmitted signal

#### Methods for calculating AOA:

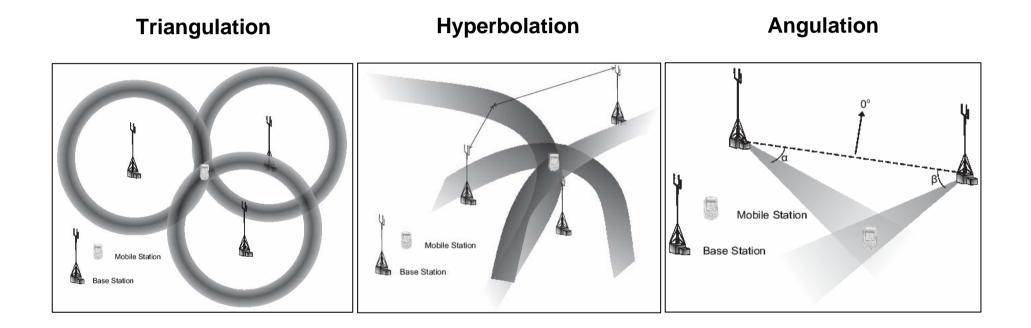
 AOA estimates can be obtained by using an antenna array. The direction of arrival of the MS signal can be calculated by measuring the phase difference between the antenna array elements or by measuring the power spectral density across the antenna array - known as beam-forming.

#### **RSS:** Received power of a signal transmitted

#### Hybrid positioning techniques:

Utilize a combination of time, time-difference, angle and signal strength measurements (e.g., hybrid TDOA/AOA, etc.)





Techniques used in Cellular Networks



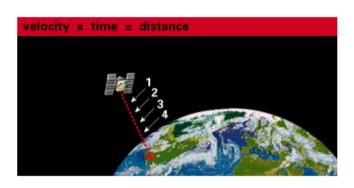
#### Measuring Distance from a Satellite

Distance to a satellite is determined by measuring how long a radio signal takes to reach our receiver from that satellite.

To make the measurement we assume that both the satellite and our receiver are generating the same pseudo-random codes at exactly the same time.

By comparing how late the satellite's pseudorandom code appears with respect to our receiver's code, we can determine how long the signal took to reach us – having a precise time information.

By multiplying that travel time by the speed of light, we can get the distance.

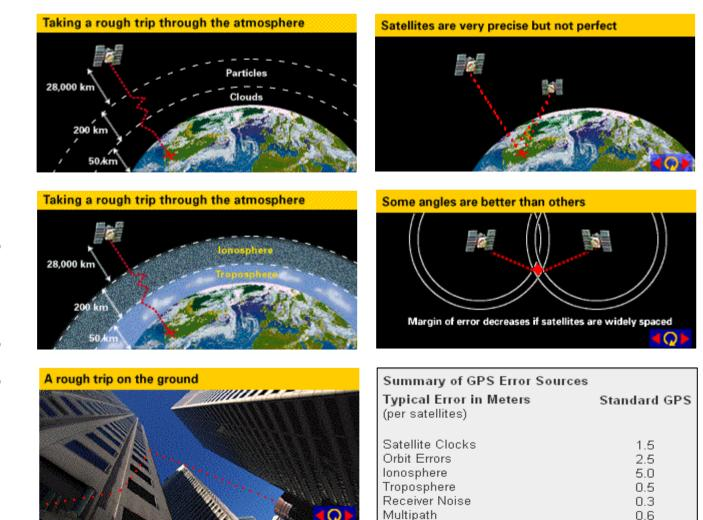


#### Synchronizing our watches

- Timing is tricky
- --- We need precise clocks to measure travel time
- --- The travel time for a satellite right overhead is about 0.06 seconds.
- --- The difference in sync of the receiver time minus the satellite time is equal to the travel time

Each satellite has a unique Pseudo Random Code





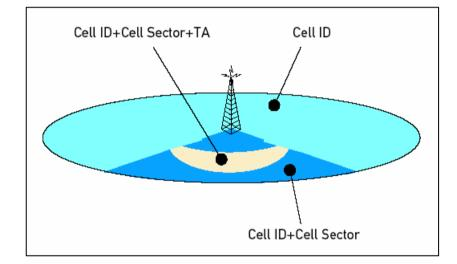


**Cell ID**: It requires the network to identify the BS (Base Station) to which the MS (Mobile Station) is communicating with and the location of that BS

**Cell ID + Cell Sector**: The location of the MS is defined as the [latitude, longitude] of the center of the cell sector

#### Cell ID + Cell Sector + TA (Time

**Advance)**: This method makes use of the time offset information transmitted from the BS to an MS. This is usually done in order to adjust the relative transmit time of a mobile handset, correctly aligning the time at which its signal will arrive at the BS.



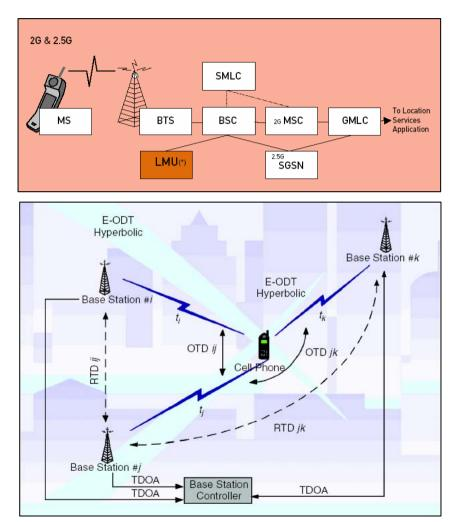


#### EOTD for GSM (Enhanced Observed Time Difference)

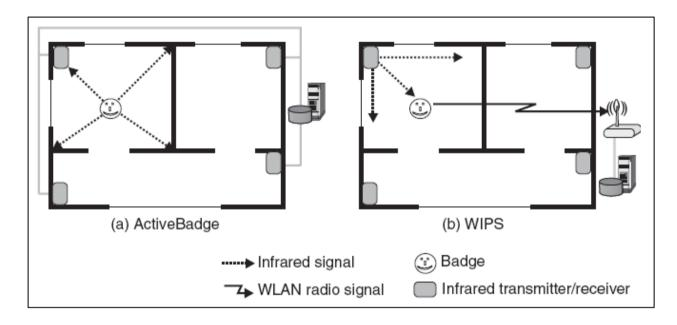
The E-OTD method requires a *synchronous network*. Location Mobile Unit (LMU) devices are therefore required to compute the clock differences between BSs and send this information to the corresponding Base Stations (BS). The serving BS then broadcasts this synchronization information to the Mobile Station (MS).

The weaknesses of the system are:

- Location estimation cannot be performed in areas without at least three visible BSs;
- (2) Multipath can degrade location measurements; and
- (3) The method is not compatible with other networks.








**RFID:** 

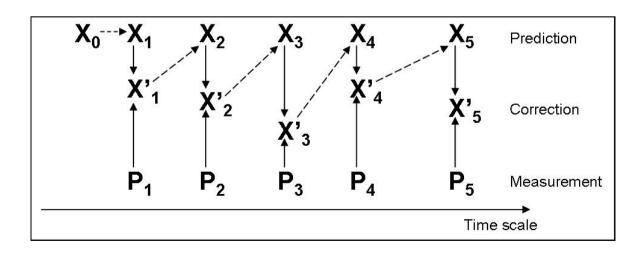
- Method: proximity sensing
- Signal: radio
- Measurement: ID
- Typical accuracy: < 3 m</li>





#### **Bayesian Filtering:**

- Bayesian filtering techniques are techniques that estimate the state of a dynamic system based on noisy sensors' measurements.
- To the specific case of location information estimation in scenarios with static or moving devices, the Bayesian filtering techniques are being used in order to optimize accuracy.

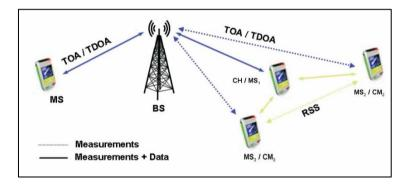


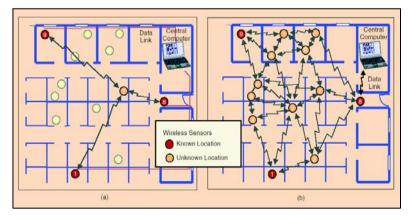


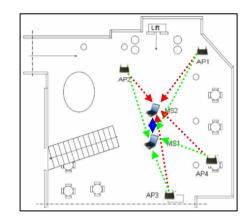
### **Cooperative Wireless Indoor Localization**

Mobile WIMAX (IEEE standard 802.16e) OFDMA (Frequency Division Multiple Access and Time Division Multiplex)

Wireless LAN (IEEE standard 802.11a-n)

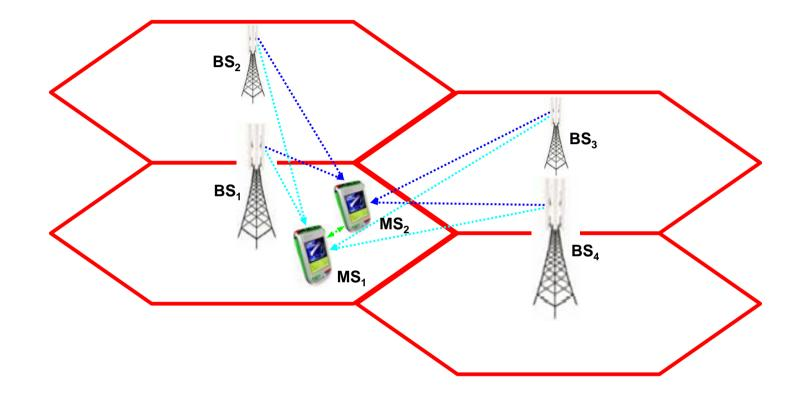






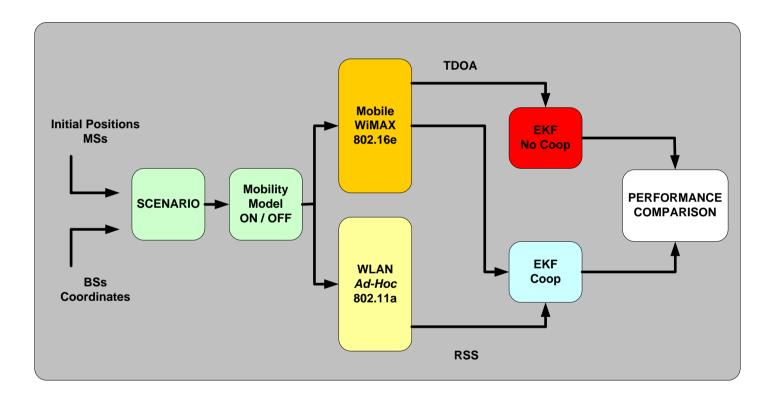






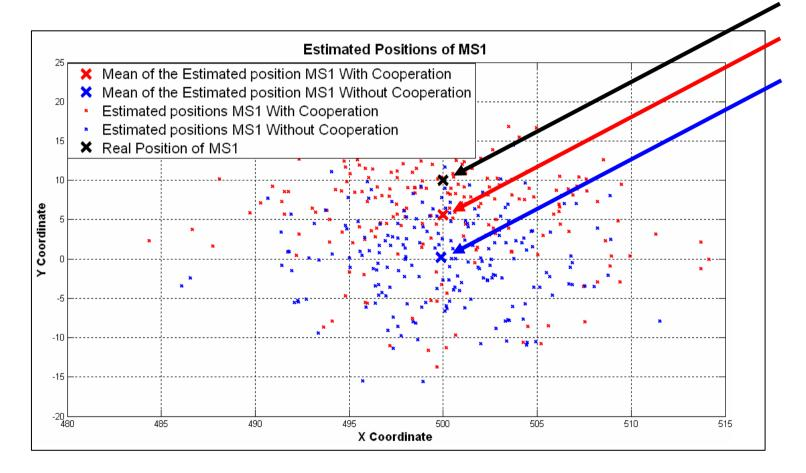
 $\rm MS_1$  and  $\rm MS_2$  are connected to  $\rm BS_1$ , which is considered as the reference BS for TDOA measurements





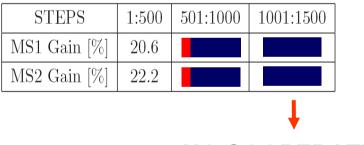


## 200 sets of 200 measurements of TDOA and RSS (Received Signal Strength)






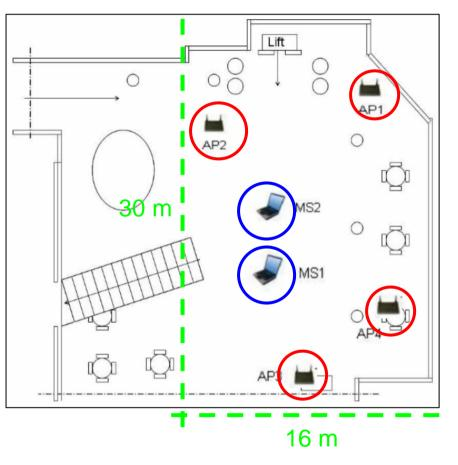
STEPS	1:500	501:1000	1001:1500
RMSE MS1 Without Cooperation	$41.62~\mathrm{m}$	43.98 m	42.56m
RMSE MS1 With Cooperation	$33.05~\mathrm{m}$	43.11 m	42.50m
RMSE MS2 Without Cooperation	$40.42~\mathrm{m}$	$43.98~\mathrm{m}$	37.56m
RMSE MS2 With Cooperation	$31.48~\mathrm{m}$	43.33 m	$37.55 \mathrm{m}$



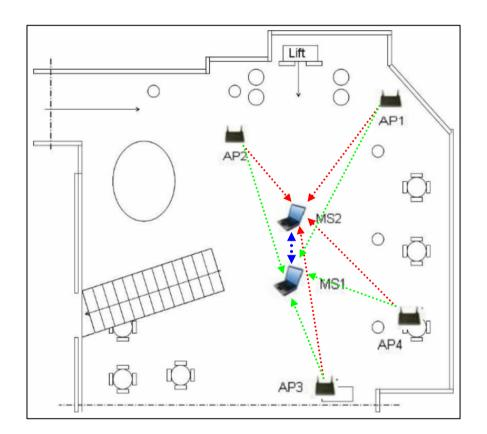
**NO COOPERATION** 



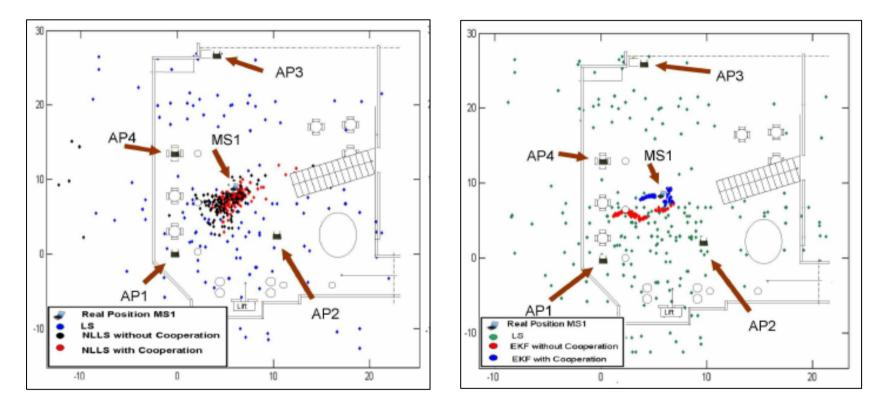






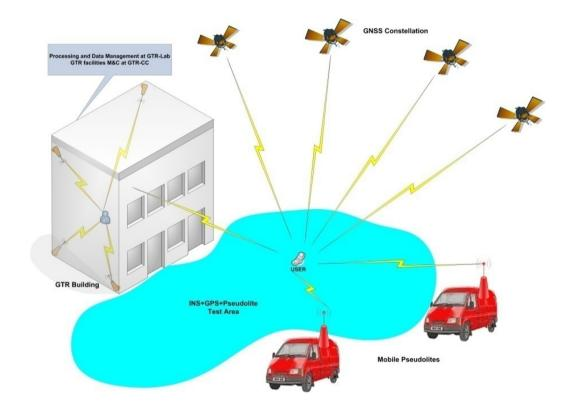






	LS	NLLS	EKF
Cooperation off	15.51 m	3.35 m	3.77 m
Cooperation on	-	2.17 m	1.61 m







# Thank You !