

The General Lighthouse Authorities' Radio Navigation Plan

Dr Sally Basker
Director of Research and Radionavigation
General Lighthouse Authorities of the UK and Ireland

Presented at CGSIC, Geneva, 28 May 2007



Contents

- The General Lighthouse Authorities
- The Changing Service Provision Environment
- e-Navigation
- The Way Ahead



The General Lighthouse Authorities

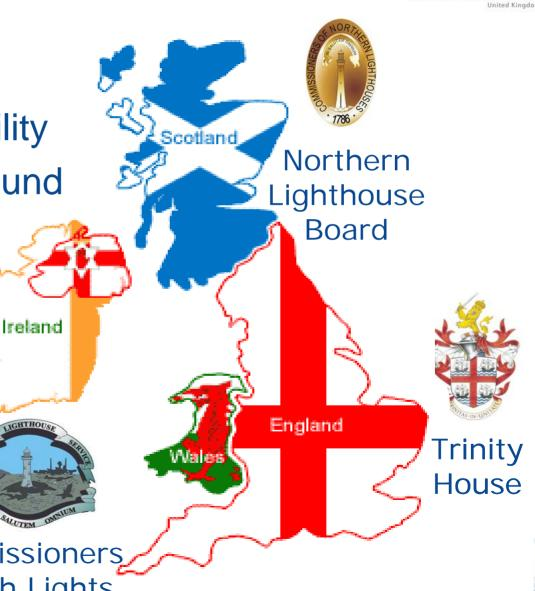
The General Lighthouse Authorities



Mission

Statutory Responsibility

Commercial background



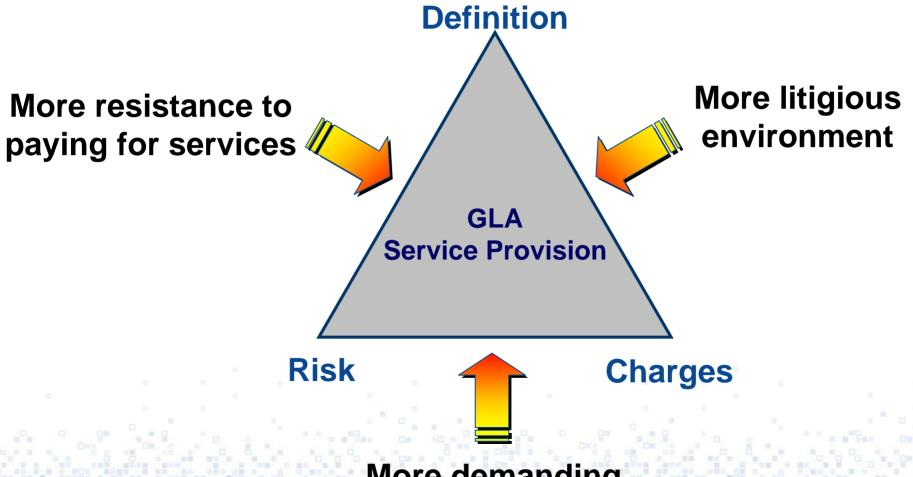
Commissioners of Irish Lights



The Changing Service Provision Environment

The GLAs' service provision is coming under increasing pressure





More demanding user requirements











The changing service provision environment



- Larger & faster vessels
- Congestion at pinch-points
- Trend to one/two man bridges
- Ubiquity of GPS and waypoint navigation
- Concern over ability to revert from electronic to traditional techniques
- In some cases safety may worsen





e-Navigation

e-Navigation – definition



 e-Navigation is the harmonised collection, integration, exchange and presentation of maritime information onboard and ashore by electronic means to enhance berth to berth navigation and related services, for safety and security at sea and protection of the marine environment

Benefits



	Stakeholder	
	Government	Shipowner
Safety	Reductions in loss of life and injury caused by grounding	Improved information clarity on the bridge leading to better decision making
Security	Enhanced shore-based surveillance based on AIS together with radar	Enhanced on-board situational awareness
Environment	Reduced risk of pollution caused by grounding or collisions	Improved passage planning optimising voyage efficiency

A 20-year change process



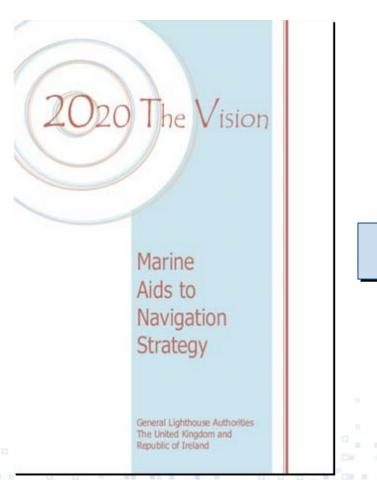
- Radionavigation systems are becoming much more predominant in the service mix of Aids to Navigation that we provide
- Strong business case
 - Advance the benefits and defer the costs
- Complexity vs flexibility
 - Highly-regulated mass market
- Defined programme to build confidence
 - managing introduction of new services
 - managing investment by all parties

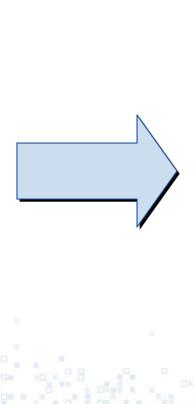



The GLA Radionavigation Plan

Taking ownership









Our GRNP will be launched at TimeNav07 in Geneva

Process



- Workshop, 7-9 February 2006
 - Invited speakers
 - Requirements capture
 - Roadmapping extreme scenarios
 - Determine and "optimised" scenario
 - Produce an optimised plan
 - SWOT analysis for critical steps
 - Propose Actions
- Production of draft plan with two review points
 - RNAV Cttee meetings in May and August
- Delivery of draft plan to Chief Execs in October 2006

GRNP Structure



- Introduction
- The changing service provision environment
 - institutional, regulatory, commercial, operational, technical and user
- The GLAs' radionavigation plan
 - GPS, Galileo, DGNSS, AIS, eLoran & Racons
- Delivering the plan
 - Implementation and planning for change
- Our commitment to the user

Key characteristics



- Adapting in the face of a rapidly changing environment
- Optimising our service provision to provide flexibility
- Allowing us to meet the needs of different users
- Collaborating extensively
- A physical aids to navigation backbone will always be required as part of a balanced approach to the aids to navigation service mix

GPS and Galileo – stand-alone services beyond the GLAs' control



GPS

- Encourage the EU to work with US GPS authorities to ensure continued availability
- Continue to assess new GPS services to ensure they meet the needs of the mariner
- Encourage and support IMOs acceptance of new GPS services into the WWRNS

Galileo

- Assess new GPS services to ensure they meet the needs of the mariner
- Encourage and support IMOs acceptance of the Galileo Open Service (and others appropriate) into the WWRNS
- Continue GLA involvement in the development of GPS/Galileo standards through IMO, IEC and ITU

AIS & Racons – services under our control



AIS

- Encourage through IMO the establishment of AIS as an approved AtoN
- Investigate the provision of virtual AtoNs and, in doing so, reiew the local and general provision of physical AtoNs
- Continue GLA involvement in the development of relevant standards through IALA, IEC, ITU
- Acquire and process AIS traffic data to develop an improved picture of ship movements

Racons

- Continue to monitor developments in radar technology and support specific studies or trials as required
- Investigate and determine the implications of IMO removing the need for backwards compatibility to S-band racons
- Continue to liaise with appropriate national and international bodies and Racon manufacturers and required, to ensure that the mariners' requirements are met

eLoran – research activity aiming to mitigate GNSS vulnerability



eLoran

- Work with our international partners to ensure that eLoran remains operational within Europe and the US in the short term
- Work to identify appropriate longterm institutional arrangements for eLoran in Europe
- Be involved in the development of eLoran standards
- Work to secure long-term funding for eLoran services
- Extend the Loran trials at Rugby to March 2010

eLoran

- Encourage the development of user equipment
- Continue our ongoing programme of work and publish the results
- Encourage and support the realisation of the ERNP through an EC communication and the implementation of recommendations pertaining to Loran
- Continue to seek wider support from other user segments and public sector domains to share future costs on an equitable basis



The Way Ahead

Illustrative e-Navigation



2008	Recapitalise GLA DGPS system & deploy AIS as an AtoN	
2011	First fully-operational GLA eLoran services	
2012	Introduce modernised GPS, Galileo and GLONASS	
2013	First fully-operational Virtual AtoNs service	
2014	New GLA e-Navigation control centres	
2015	e-Navigation v1.0	
2025	e-Navigation v2.0	



The General Lighthouse Authorities

Delivering a reliable, efficient and cost-effective AtoN service for the benefit and safety of all mariners